

Key		
Signer Low s (signe Traffic Green Walk y Cycle Pedes 171 Natior	d cycle route on-road d cycle route off-road peed restriction d as 10-20mph) -free path* Circular cycle route your bike lane strian streets - cycling permitted nal Cycle Route number Sea Cycle Route parking / Lockers	University / College / School Library Bike shop Cycle self repair station Cycle hire Toucan crossing Train station Public toilet One-way / Steep Barrier or steps (The barriers are accessible to regular bikes but some may not be passable to tandems, trikes, or to those with tag-ons or other adapted bikes.) Camperdown, Templeton, Clatto and armac-surfaced and may be muddy).







GACLE MAP EEGNNG

DUNDEE CYCLE MAP



For more information on walking and cycling in Dundee, and where to find more copies of this map, visit **www.dundeecity.gov.uk**

Produced by FourPoint Mapping for Dundee City Council. Cartography © FourPoint Mapping All rights reserved. No part of this publication may be reproduced, stored in a retrieval system or transmitted, in any form or by any means, electronic, mechanical, photocopying recording or otherwise, without the permission of the publisher and copyright owner.

The representation of a track or a path is no evidence of a public right of way. Users of all routes shown on this map do so entirely at their own risk. We cannot guarantee that all routes and bridleways will always be passable by bike particularly in wet weather. Dundee City Council and partners accept no responsibility for omissions or

Cycling safety

Before setting off

- Before heading off have a look over your bike, especially if you've not been out for a while. Brakes (working), chain (oiled and not too loose/tight) and tyres (pumped) are what you want to check foremost. If it has been a long time since your bike was ridden, consider popping along to your local bike shop or bike project.
- Think ahead! Hopefully you won't need it, but a pump, spare inner tube and puncture kit can save turning a bike ride into a long walk. It's not a bad idea to carry a bit of cash too for a taxi in case a mechanical proves beyond abilities.
- If you're planning on stopping off along your route, then make sure to pack a sturdy lock. Your local bike shop will be able to recommend a good one.

Clothing

• There's no such thing as bad weather, just inappropriate clothing! Dress for the weather you have but prepare if there's a suggestion it could turn

City centre inset

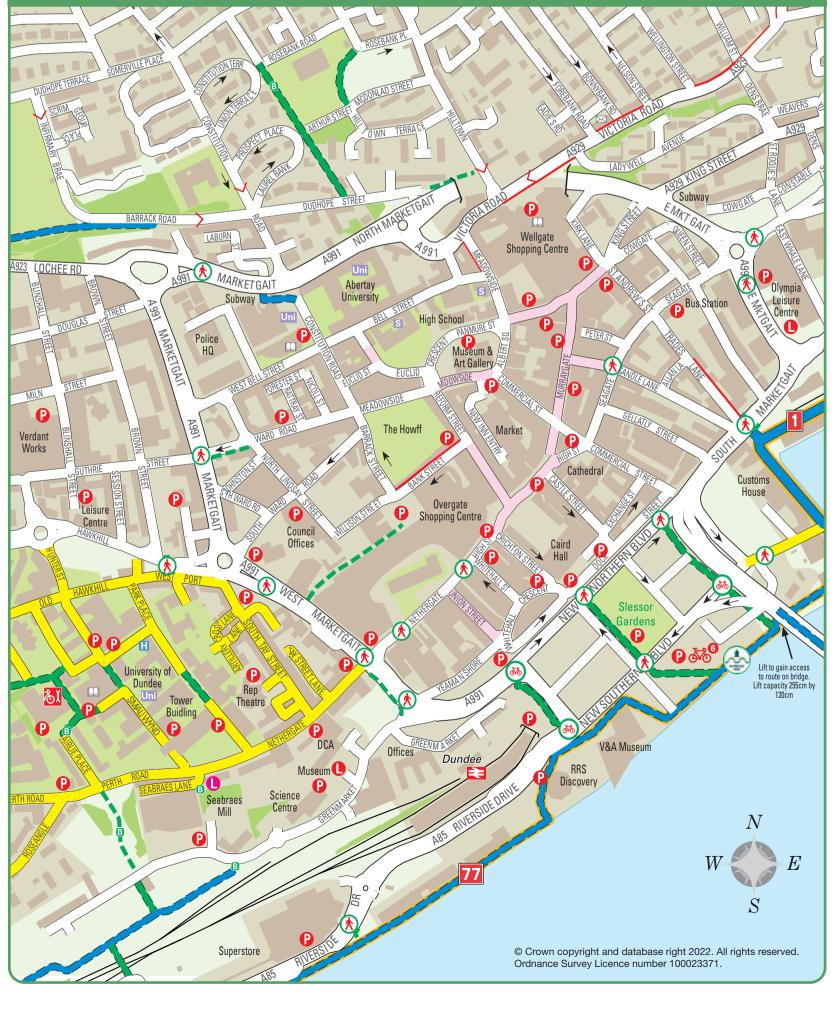
- At night reflective material can help you be If riding with children, ride behind them picked up by car headlights to highlight your presence, especially if it is in motion like on your ankles.
- Visibility is not just about the clothes you wear but also about your position in the road. Make sure you ride where you can be seen by other road users.
- If it will make you feel safer, consider wearing a helmet but be aware of its limitations – it won't make you invulnerable.

Lights

 Check your lights are working; it is a legal requirement to have a white front and red rear light lit at night. Flashing lights are ok, but the Highway Code suggests it's best to use steady lights on unlit roads.

Advice for riding on-road

- You must follow the Highway Code. Be aware of what is happening all around
- you at all times.



needed.

 this will ensure that cars overtaking will not drive too close to them.

 Use clear signals so other road users know exactly what you are doing. • Consider the weather conditions; just like driving, different riding skills will be

Websites with more information www.cyclinguk.org/ride/commuting

Advice for riding on shared paths

• You now have the right to cycle on most land in Scotland providing that you act Outdoor Access Code. If there is a marked path for cyclists keep to that path. Be prepared to give way or slow down for others particularly near bends, gateways etc.

and wheelchair users, and take care around horse-riders leaving them plenty of room.

• Be aware of the needs of others, let them • When you drive always give cyclists and slightly further out away from the kerb know you are approaching, pass slowly with care.

Cycling training

• In Dundee, cycle training is offered at many schools through Bikeability and Play on Pedals. Ancrum Outdoor Centre offers a range of training courses for adults to become ride leaders and increase confidence – including mountain bike courses. Some national organisations also

Be aware that cyclists may ride 2

provide courses but you may need to travel. More information bikeabilityscotland.org/

responsibly and always follow the Scottish www.cyclinghub.scot/course/essentialcycling-skills-

As a driver

Government statistics tell us that driver error is a significant factor in most cycling • Give way and be courteous to pedestrians accidents. As a motorist, you have more opportunity to prevent a cycling casualty than as a rider. Always:-

Signed cycle route on-road

Cycle lane

Uni

Coll

5

あĭ

___₹

-

Cycle locker

University

College

School

Library

Bike shop

Cycle hire

Toucan crossing

Pelican crossing

Public toilet

downhill)

Miley are not tarmac-surfaced and may be muddy).

One way street

Railway with station

Steep (arrow points

The barriers are accessible to regula

bikes but some may not be passable to tandems, trikes or to those with tag-ons

Barrier or steps

or other adapted bikes).

*Off-road paths at Camperdown, Templeton, Clatto and The

- plenty of room and be patient.
- Junctions are dangerous for cyclists always look twice Do not cut in or turn left after overtaking
- cvclists. Make sure you understand how
- advanced stop lines and cycle lanes work and do not park in cycle lanes.
- Look for cyclists when you or your passengers are opening car doors.
- abreast or away from the gutter in the primary riding position. This may give them a better view of the road and encourages drivers into safer overtaking manoeuvres.
- You may not have had consideration fo cyclists as part of the driving test, but everyone should know the parts of the Highway Code that protect cyclists.

More information www.cyclinguk.org/blog/victoriahazael/drivers-need-know



A cyclist must exercise due care and attention at all times, and obey the Highway Code, including all traffic signs and traffic signals.

You CAN cycle....

- on bridleways and byways but you must give way to walkers and horse riders.
- on cycle tracks and bus lanes if the lane signs include a cycle symbol.

You CANNOT cycle.....

- on a pavement or a footpath unless there is a right to do so.
- at night without appropriate lights and reflectors.

On all routes...

Please be courteous! Always cycle with espect for other cyclists, pedestrians, people in wheelchairs, horseriders or drivers and acknowledge those who give way to you.

Enjoy Scotland's utdoors responsibly

veryone has the right to be on most land and and water providing they act responsibly. Your ccess rights and responsibilities are explained ully in the Scottish Outdoor Access Code.

Vhether you're in the outdoors or managing the outdoors, the key things are to:

- Take responsibility for your own actions. • Respect the interests of other people.
- Care for the environment.

Visit outdooraccess-scotland.com or contact vo local Scottish Natural Heritage office.



Beyond Dundee

National Cycle Network

The National Cycle Network (NCN) is a network of over 14,000 miles of promoted routes for cycling and walking throughout the UK. Within Dundee, the NCN routes follow the Green Circular.

If you fancy exploring a bit further south NCN Route 1 will take you over the Tay Road Bridge to Tentsmuir Forest and St Andrews along the Fife Coastal route. Or you could head east and along the lovely Angus Coastal route off-road path, past Monifieth to Carnoustie, Easthaven and Arbroath. Try heading west, across the Carse of Gowrie which is known for very flat quiet roads and easy, fast cycling. The NCN 77 connects Invergowrie,

For further details contact Sustrans on 0845 113 00 65 or visit: www.sustrans.org.uk



The River Tay Way

The River Tay Way is a new longdistance active travel route linking communities along the Tay. The 🕺 🎆 cycling route (104km) follows NCN 7 and 77 between Kenmore and Dundee; the walking route (78km) follows core paths between Kenmore and Perth.

The North Sea Cycle Route

The North Sea Cycle Route, also known as Eurovelo 12 is a tourism project which links cycle routes around the North Sea area. The route in Dundee follows NCN Route 1. The

Bike on a bus The X7 Coastrider from Stagecoach connects Dundee with Arbroath, Aberdeen and Perth and can take up to 5 bikes free. This means you can take a one way ride (with the wind at your back) and get the bus home

Signed cycle route off-road Low speed restriction (signed as 10-20mph) ₩ 01382 461212 Traffic-free path Green Circular cycle route Belfords Walk your bike 01382 834620 Pedestrian streets (cycling permitted) ₩ 01382 505683 National Cvcle Network route number Cycle parking ₩ 01382 884414 Dundee Cycle Hub **940** 01382 339491 Cycle self repair station



Problems?

ot all of the routes shown are gularly inspected – if you find any fects then please call the Counci oads helpline, free on 0800 232323 r email cycling@dundeecity.gov.



Bike shops - 🚹 Spokes

01382 666644 8 Annfield Road, DD1 5JH

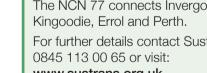
Nicholson's Cycles 2 Forfar Road, DD4 7AR

Kingsway West, DD3 8QB

Lanka House Group Lanka House, Barns of Claverhouse, DD4 9RA

EBS Cycle Centre Unit 2A City Quay Camperdown Street Dundee, DD1 3JA

Waterfront Place, DD1 4EZ







6,000km route joins Scotland, England, the

Strathern Road.

Netherlands, Germany, Denmark, Sweden and Norway. For more information see the website at: www.northsea-cycle.com

Other rides around Dundee The cycle path from Claypotts along the

dual carriageway to Arbroath makes a safer direct route staying off the busy road. For the more adventurous, north of Dundee

is the Sidlaws - challenging Mountain Biking country – via quiet country roads. A suggested starting point is Balkello Woodland near Kirkton of Auchterhouse, with easier climbs up wide tracks and technical narrow single track to test the

skilled and fearless. Also to the north of Dundee is the disused Newtyle Railway Line accessible from Rosemill to Aucherhouse – hopefully one day the route will be re-opened for cycling all the way to Newtyle and Blairgowrie.

Places to visit

Dundee is a green city with many parks and open spaces, mostly linked by the cycleway network. Parks such as Balgay Park and Baxter Park are full of nteresting historic features. The only public bservatory in Britain is in Balgay Park. Caird Park and Dawson Park are great or recreation and sport with a variety of itches available to book.

Dawson Park is also home to the Duntrune Demonstration Garden, with lots of interesting suggestions for your garden or allotment. Dawson Park is easily accessible from the Green Circular at Claypotts and from the cycle lane on

Dundee's largest park is Camperdown

Camperdown in which Admiral Adam

Country Park, named after the Battle of

Duncan defeated the Dutch Navy. There

s a Wildlife Centre, adventure play area

many exotic and unusual trees including

the Camperdown Elm.

and a golf course. The arboretum contains and Ninewells Hospital.

Templeton Woods and Clatto Park are just a short cycle away. If you go slowly through the woods you might even spot a red squirrel or two.


It's quite a climb up Dundee Law, formed by lava from a volcano 40 miles away and 395 million years ago. However the panoramic views across the city and beyond from the top certainly make the climb all worthwhile. The Dighty Burn dissects the north of the city, with attractive green spaces at Finlathen Park, Drumgeith Park, Douglas and Seven Arches. The Green Circular runs close to the Dighty in many places, making for a quiet ride in a more natural landscape. Interpretation boards explain the wildlife and history of the burn.

On a calm day, the cycle along the Tay Estuary from Riverside Nature Park to Broughty Ferry is one of the easiest and most interesting rides in Britain. Without any hills for 15 kilometres, you will enjoy fantastic views of the river. Points of interest include public art sculptures, bridges to Fife, airport, busy docks and stony and sandy beaches. Look out for seals and cormorants near the rail bridge.

Castles, museums and art galleries

There are four largely complete castles in Dundee. They date from the 16th century or earlier. Dudhope Castle, a fortress and tower house is the closest to the city centre, situated in Dudhope Park. Mains Castle, in Caird Park, was built by Sir David Graham. To the east of the city is Claypotts Castle, once owned by John Graham (Bonnie Dundee). Broughty Castle is our only castle open to the public, situated on the harbour wall in Broughty Ferry. It houses a museum and is a great spot for dolphin watching.

Dundee, placed by the Tay, has a long association with the sea. Our maritime heritage is on the Green Circular at the Docks international centre of design for Scotland and Waterfront. The Frigate Unicorn is moored - the first design museum to built in the at City Quay in Victoria Dock. It was launched UK outside London - and features touring n 1824 and is the oldest British warship afloat and open to the public. The North Carr Museum. Lightship is also at Victoria Dock awaiting restoration. RRS Discovery is alongside the V&A. The visitor centre explains the fascinating history of Captain Scott's Antarctic Broughty Ferry was once a seaside resort exploration. If you are interested in Dundee's industrial heritage then visit Verdant Works to learn about the textile mills. Dundee Museum of Transport includes a collection of antique bikes as well as powered vehicles of all types.



Dundee Contemporary Arts hosts arts exhibitions throughout the year and McManus Galleries has a museum and art exhibitions. Dundee Science Centre is a great trip out for the family.

V&A Museum of Design Dundee is the exhibitions from the Victoria & Albert

Broughty Ferry

and fishing village. It still has a village atmosphere and has lots of cafés, pubs and restaurants, providing a welcome break on any walk or cycle. There is an award winning beach, with life guards in the summer and play area and crazy golf course. See www.cometobroughty.co.uk

Local nature reserves

Dundee has three local nature reserves -Trottick, Broughty Ferry and the Tay Estuary at Riverside Nature Park. Each has its own special wildlife managed with the help of volunteers, and there are events every year. They are readily accessible by bike on the Green Circular. Information panels at each explain what lives there.

Riverside Nature Park looks over the Tav Estuary and has been created from Dundee's old landfill site. Trees and wildflowers have been planted to form new wildlife habitats. is always worth a visit to see wading birds in Invergowrie Bay - many have travelled from around the world to get here.

Trottick Ponds are old linen mill ponds, dating back to the 1790's. The mill has long since been converted to housing, but the ponds, water channels and sluice gates remain, with resident ducks and swans and visiting otters and heron.



Broughty Ferry Local Nature Reserve is formed on ancient sand dunes, making a haven for wildflowers and garden birds. It is sandwiched between the East Coast main line and the old branch line to Forfar. The Miley near Lochee is an urban wildlife oasis. It once was the place of noisy trains

Support for cycling

Dundee Botanic Gardens is part of the

University of Dundee, with a fine collection

gardens, and green houses. Connected by

a cycling route between the Green Circular

of plants from around the world, in open

Dundee Cycling Strategy

The Strategy is here: www.dundeecity. gov.uk/service-area/city-development/ dundee-cycling-strategy

Information on new cycle friendly infrastructure is available on the city council website and pages like https:// broughtyferryactivetravel.com/

Dundee Cycling Forum

The forum for cyclists started meeting in 2016. It aims to provide an independent platform for cyclists to support each other, and to help communicate with the council. The cycling forum is supported by Dundee's Outdoor Access Forum. More information at:

www.facebook.com/DundeeCycling/

Dundee's new Cycle Hub

Pop into Dundee's new Active Travel Hub at Waterfront Place for information on walking and cycling in Dundee. The hub also offers training sessions and led rides.

Cvcle hire

ou can hire bikes from some local bike shops. There is also a new e-bike sharing scheme, which uses docking stations in Dundee City Centre and Broughty Ferry. More docking stations are planned to extend across the city. More information from RideOn Dundee.

https://rideondundee.com/ https://www.spokescycles.net/ http://electricbikesscotland.co.uk/ http://www.lankahouse.co.uk/



Cycle training and therapy

cycle training programme. There are 3 levels from the basics of balance and control, all the way to planning and making independent journeys on busier roads. Bikeability is being rolled out across Dundee schools aimed at later primary classes, providing the skills and confidence for all kinds of cycling.

Cycling to improve physical and mental wellbeing are the focus of projects in Dundee and include easy led rides on electric trikes and bikes. Find out more at

www.greenhealth.scot/cyclingprojects More cycling, more fun

Dundee has a range of purpose built cycle sport facilities. There is a BMX park, a velodrome and a Mountain Bike Skills Trail. BMX riders are welcome at the large skate park in Dudhope Park and smaller skate parks in South Road Park and Finlathen Park. The velodrome is a 400m oval, the largest in Scotland and the only velodrome outside Edinburgh and Glasgow. It has recently been given an overhaul as part of the development of the Regional Performance Centre for Sport. The Templeton Tangle is our skills trail for mountain bikers. It features a range of

Technical Trail Features, including berms, Bikeability is today's government recognised drop-offs and table tops. There is over a kilometre of purpose built fun trail free to use to practice skills before tackling the natural single track paths of the woods.



Develop your cycle skills by joining up with a cycle club or get some professional coaching. Ancrum Outdoor Centre offer training for leading leisure rides on-road or easy track to full on Mountain Bike leading even at night! They also offer bike mechanic COURSES. WWW.ancrum.com

Mountain bike route cards

Dundee has a network of mountain bike trails across their parks and woodlands. Most can be connected together via Dundee's Green Circular cycle friendly route. There are 7 mini MTB trails in total and they range from between 1.5km and 3km in length. The cards give information on difficulty and challenges of each route. More information at:

www.dundeecity.gov.uk/outaccess/ biketrails

Cycling clubs

Dundee has well established cycling club, some organise serious competitions and long day rides, others social and leisure rides or coaching for novice cyclists or children. New members are always welcome. There is something for all ages and abilities. More information at: www.dundeecycling.co.uk

Safer streets

This edition of the Dundee Cycle Map includes streets which are signed as 10mph, 15mph or 20mph. 10mph is the limit in our



steaming to Newtyle, but forms ar easy flat cycle link, and peaceful escape right in the city. It is looked after by volunteers of the Scottish Wildlife Trust

Wildflower meadows are springing up across Dundee. These aim to improve biodiversity of areas that were once mown only to make them look neat. Look out for them at Riverside, Trottick and Monifiet They are great for butterflies.

Sports centres

The main public sport facilities are DISC, Olympia, Lochee, Lynch and Douglas centres. The Universities and some schools also have facilities available at certain times. Showers and cycle parking are available at Olympia. Charges apply, please contact reception for information. Dundee Regional Performance Centre for Sport has opened in Caird Park, easily accessed from the Green Circula and includes a floodlit Velodrome. Grassy beach is home to the Royal Tay Yacht Club and Dundee Sailing Club. You will be able to see many of their boats either in the compound or out on the Tay durin events. They have a programme o races for several different classes of craft, and have cadets sessions for young sailors. Please ride slowly here if there is an event on as they have to move equipment across the Green Circular to get to the water.

parks, 15mph around Dundee University and 20mph in some of our residential areas. Lower traffic speeds help keep out streets safe and more appealing for walking and cycling. As you cycle around Dundee, you will also come across Advanced Stop Lines at many traffi lights. These are designed to let cyclists to the front of the queue to make you more visible to motorists These simple lines of paint are proven to help reduce accidents

Put something back into ocal cycling

Already enjoying your riding in Dundee, why not put something back? You can volunteer to help with the Cycling Forum, join the Sustrans Network Volunteers. become a cycling champion at your place of work or help run one of the cycling clubs. There are courses available to help develop leadership or coaching skills. Look out for volunteer sessions looking after our trails.