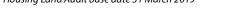
Dundee Housing Land Audit 2019

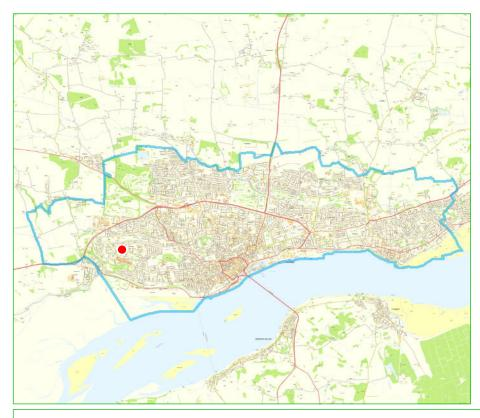
Site Reference No :	201205	
LDP1 Reference :	H43	
LDP2 Reference :	H02	
Site Name :	LAND AT EARN CR	ESCENT (SOUTH)
Owner/Developer :	DCC	
Status :	ALDP	
Area (ha) :	0.56	
Capacity :	20	
Units To Build :	20	
Greenfield :	Ν	
Effective :	Y	
Constrained :	Ν	Status
		H = Dundee Local Development I ALDP = Allocated Local Developr DEPC = Detailed Planning Conser

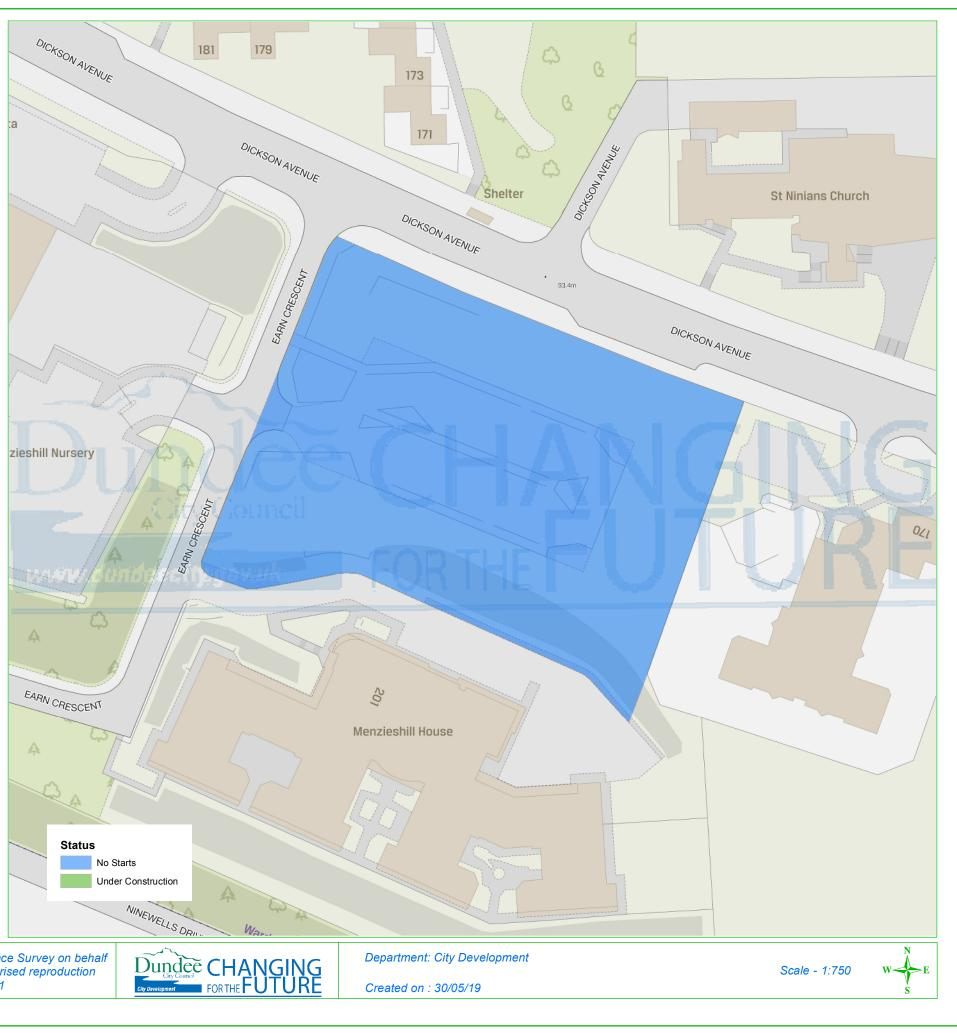
t Plan Housing Allocation oment Plan 2 DEPC = Detailed Planning Consent CONS = Under Construction

Housing Land Audit base date 31 March 2019



Programme (2019-2026)	2019- 2020	2020- 2021	2021- 2022	2022- 2023	2023- 2024	2024- 2025	2025- 2026	LATER YEARS
	0	0	0	0	10	10	0	0





This map is reproduced from Ordnance Survey material with the permission of Ordnance Survey on behalf of the Controller of Her Majesty's Stationery Office © Crown Copyright. 2019. Unauthorised reproduction infringes Crown copyright and may lead to prosecution or civil proceedings. 100023371