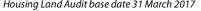
Dundee Housing Land Audit 2017

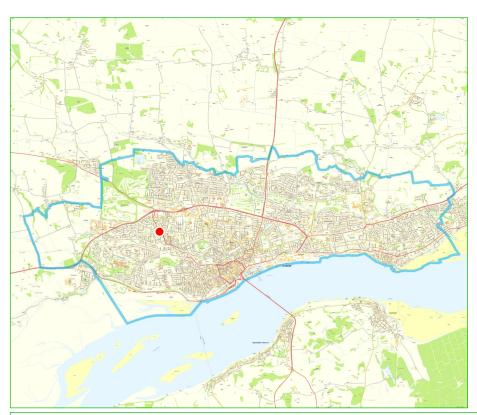
Site Reference No :	200808
LDP Reference :	H25
Site Name :	ANGUS STREET
Owner/Developer :	DUNDEE CITY COUNCIL
Status :	ALDP
Area (ha) :	0.3
Capacity :	10
Units To Build :	8
Greenfield :	Ν
Effective :	Υ
Constrained :	Ν

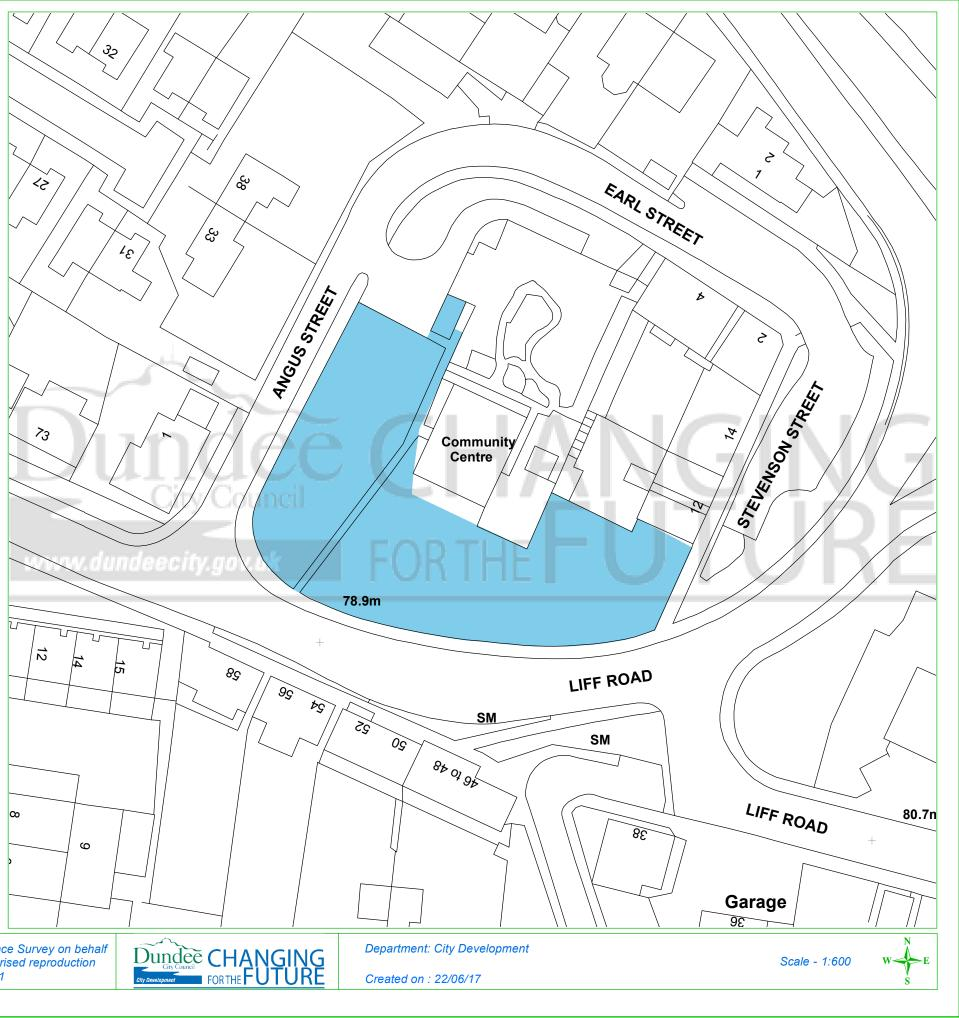
Status H = Dundee Local Development Plan Housing Allocation ALDP = Allocated Local Development Plan DEPC = Detailed Planning Consent CONS = Under Construction

Housing Land Audit base date 31 March 2017



Programme (2017-2024)	2017- 2018	2018- 2019	2019- 2020	2020- 2021	2021- 2022	2022- 2023	2023- 2024	LATER YEARS
	0	8	0	0	0	0	0	0





This map is reproduced from Ordnance Survey material with the permission of Ordnance Survey on behalf of the Controller of Her Majesty's Stationery Office © Crown Copyright. 2017. Unauthorised reproduction infringes Crown copyright and may lead to prosecution or civil proceedings. 100023371