## **Dundee Housing Land Audit 2017**

Site Reference No :	201101
LDP Reference :	
Site Name :	GRAY'S LANE
Owner/Developer :	RAMSAY'S PROPERTIES LTD
Status :	CONS
Area (ha) :	1.2
Capacity :	12
Units To Build :	12
Greenfield :	Ν
Effective :	Υ
Constrained :	Ν

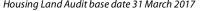
Status H = Dundee Local Development Plan Housing Allocation ALDP = Allocated Local Development Plan DEPC = Detailed Planning Consent

Housing Land Audit base date 31 March 2017

0

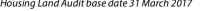
0

0



Programme (2017-2024)

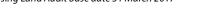
CONS = Under Construction								
2019-	2020-	2021-	2022-	2023-	LATER			
2020	2021	2022	2023	2024	YEARS			



CONS = Under Construction								
2019-	2020-	2021-	2022-	2023-				



CONS = Under Construction							
	2019-	2020-	2021-	2022-	2023-	LATE	



2017-2018

12

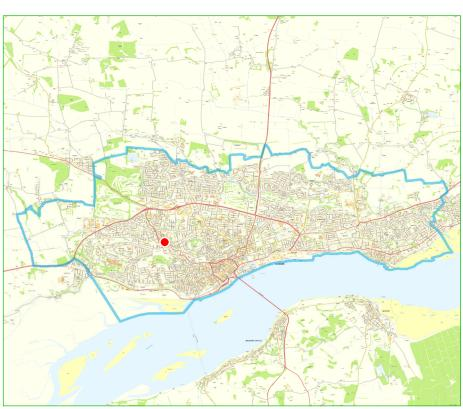
0

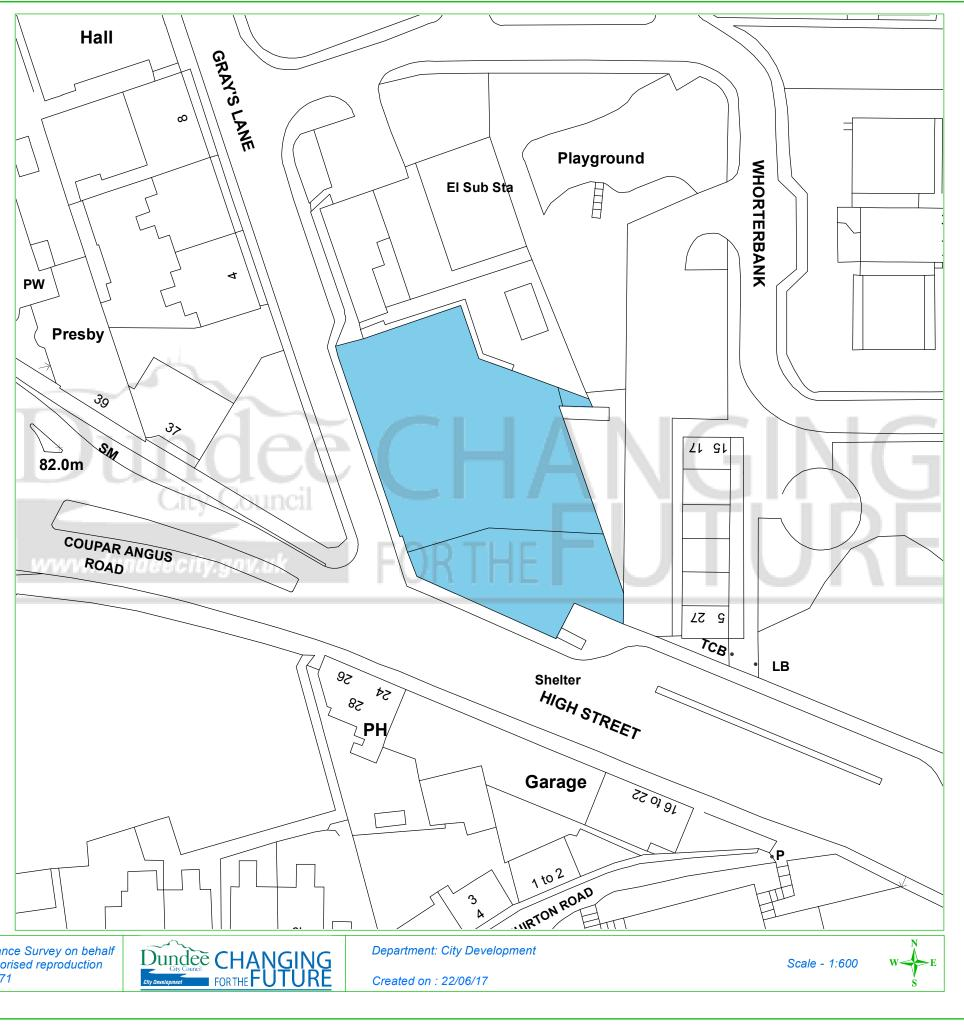
0

0

		0000 - 0		idetion		
2018-	2019-	2020-	2021-	2022-	2023-	LAT
2019	2020	2021	2022	2023	2024	YEA

0





This map is reproduced from Ordnance Survey material with the permission of Ordnance Survey on behalf of the Controller of Her Majesty's Stationery Office © Crown Copyright. 2017. Unauthorised reproduction infringes Crown copyright and may lead to prosecution or civil proceedings. 100023371