Strategic Environmental Assessment of the

Draft Dundee Outdoor Access Strategy 2012-17

Environmental Report January 2012

Contents

1. Non-technical summary	
1.1.1. Purpose of this Environmental Report 1.1.2. Key Facts 1.1.4. SEA activities to date 2. Plan context 2.1. Description of the Outdoor Access Strategy	4 7 12
2.2. Relationship with other Plans, Programmes and Strategies	13
2.3. Relevant aspects of the current state of the environment	14
2.4. Environmental Problems	21
2.5. Likely evolution of the environment without the Dundee Outdoor Access	s Strategy.23
2.6. SEA Objectives	23
Assessment of environmental effects and measures envisaged for preventiand offset of significant adverse effects 3.1. Alternatives to which SEA was applied	25
3.2. Assessment Methods	25
3.3. Summary of the assessment of the Dundee Outdoor Access Strategy	27
3.4. Assessment of alternatives - cumulative and synergistic effects	28
3.5. Measures envisaged for the prevention, reduction and offsetting of sign	nificant
adverse effects	30
4. Monitoring5. Next steps	34
Appendix A: Links to other PPS and environmental objectives	
Appendix B: Full assessment results	
Appendix D: Designated Sites	
List of Scheduled Ancient Monuments	

1. Non-technical summary

1.1. Introduction

1.1.1. Purpose of this Environmental Report

As part of the preparation of the Dundee Outdoor Access Strategy 2012-17, Dundee City Council is carrying out a Strategic Environmental Assessment (SEA). SEA is a systematic method for considering the likely environmental effects of certain Plans, Programmes or Strategies (PPS). SEA aims to:

- integrate environmental factors into PPS preparation and decision-making;
- improve PPS and enhance environmental protection;
- increase public participation in decision making; and
- facilitate openness and transparency of decision-making.

SEA is required by the Environmental Assessment (Scotland) Act 2005. The key SEA stages are:

Screening	determining whether the	PPS is likely	to have significant

environmental effects and whether an SEA is required

Scoping deciding on the scope and level of detail of the Environmental

Report, and the consultation period for the report – this is done in consultation with Scottish Natural Heritage, The Scottish Ministers (Historic Scotland) and the Scottish Environment Protection Agency

Environmental Report

publishing an Environmental Report on the PPS and its environmental effects, and consulting on that report

Adoption providing information on: the adopted PPS; how consultation

comments have been taken into account; and methods for monitoring the significant environmental effects of the implementation of the PPS

Monitoring monitoring significant environmental effects in such a manner so as to

also enable the Responsible Authority to identify any unforeseen adverse effects at an early stage and undertake appropriate remedial

action.

The purpose of this Environmental Report is to:

- provide information on the Dundee Outdoor Access Strategy 2012-17;
- identify, describe and evaluate the likely significant effects of the Dundee Outdoor Access Strategy 2012-17, and any reasonable alternatives;
- provide an early and effective opportunity for the Consultation Authorities and the public to offer views on any aspect of this Environmental Report.

1.1.2. Key Facts

Name of Responsible Authority	Dundee City Council	
Title of PPS	Dundee Outdoor Access Strategy 2012-17	
What prompted the Strategy (e.g. legislative, regulatory or administrative provision)	Review of the 2005-2010 A Liveable City, Dundee Outdoor Access Strategy.	
Subject (e.g. transport)	Outdoor Access	
Period covered by Strategy	2012 - 2017	
Frequency of updates	Every 5 years	
Area covered by Strategy	Dundee City Local Authority Area	
Purpose of Strategy	The strategy directs outdoor access provision in Dundee, setting strategic framework and practical action. It is the city's response to the Land Reform Act, encouraging active travel and the use of green spaces for health, recreation and well-being.	
Objectives of Strategy	To help guide investment and management of our city's open spaces to be accessible and more attractive and enjoyable for all.	
	To encourage responsible access and promote access rights.	
	To ensure the council delivers its duties and uses its powers to uphold its statutory requirements.	
Contact point	To help Dundee become a healthy and sustainable city. John Whyman Outdoor Access Officer, Dundee City Council Environment Department, 353, Clepington Road, Dundee DD3 5PL.	

1.1.3. Key Findings

The main results of the assessment process are:

The Strategy may influence and be influenced by a range of other plans, programmes and environmental objectives relating to the topics scoped into the Environmental Assessment (biodiversity, flora, fauna, human health, material assets, landscapes and cultural heritage). These plans, programmes and objectives are from a range of sources and include both local and national documents.

An assessment was made of the relevant aspects of the current state of the environment in relation to the topics scoped into this report. This provides a baseline from which to assess the Strategy and its potential effects. The report outlines the sites which are of most importance to the assessment and provides data on the usage of currently signposted and promoted path networks in Dundee.

The Strategy carries forward continual development from the previous outdoor access strategies for Dundee. Many of the objectives and priority projects described in the strategy are carried forward from the previous outdoor access strategies for the City of Dundee, revised to demonstrate contribution to the Dundee Single Outcome Agreement, while continuing to link to the Local Community Plans. Some objects and priority projects have already been included in SEA Environmental Reports for the Public Open Space Strategy and the Core Path Plan. The emphasis of the Outdoor Access Strategy of 2005-2010 was on participation, which continues into the new strategy, although there are new opportunities for health promotion and community engagement.

Environmental problems related to the Outdoor Access Strategy include:

- the promotion and signposting of paths may increase visitor numbers to sites of important natural and cultural heritage sites and increase potential damage to these sites through legitimate access and antisocial behaviour
- the potential for disturbance to the Firth of Tay site and to European Protected Species
- the threat of invasive weed species, particularly along riparian routes
- the unauthorised or illegal access as use of motorised forms of recreation, damaging sites and features
- areas of local landscape and amenity significance are locations which are likely to be desired for developing access, could be affected by extending the path networks, or their longer term maintenance and associated infrastructure
- attractive areas can be particularly sensitive to disturbance
- the potential for cumulative effects of increased use of paths networks
- the increased maintenance burden with an increasing path network

The environmental protection objectives relevant to the Strategy are:

- To maintain and enhance biodiversity, flora, and fauna
- To avoid damage or disturbance to European Protected Species and provide positive opportunities.
- Provide appropriate opportunities for people to come into contact with and appreciate wildlife and wild places
- Provide opportunities for healthy outdoor activities
- Maintain and improve the material assets of paths and green space
- To conserve and where appropriate enhance the historic environment and cultural heritage

- Promote access to the historic environment
- To maintain and enhance the quality of landscapes and townscapes.
- To improve the quality of surroundings

These objectives have been used to assess the strategy, so that for each key Action an assessment has been made as to the likely effects against each of the above environmental objectives. The cumulative and synergistic effects were also assessed. In general the adoption of the Strategy is likely to have a positive overall effect on the Dundee environment. The strategy promotes access to areas of natural, landscape and cultural heritage importance, as these tend to be popular places for people to visit, but also to take into consideration land management and any negative environmental impacts. The strategy will be used to promote responsible access to such sites and additional interpretation materials will be used to encourage responsible path use. The strategy also presents opportunities for habitat and landscape enhancements and access improvements to a variety of landscapes and townscapes, with the potential for education, volunteering and community stewardship to sustain value and benefit. Negative effects of the strategy were found to be that additional signage may provide more clutter on the landscape and there is potential that with increased use there could be an increase of litter, graffiti and user conflict in open spaces.

It is possible that the effect of any impacts that do arise may become increasingly significant when combined with other factors. This is likely to be the case where there is development of the rest of the path network and construction activities occurring concurrently with any core path activities. There are construction elements to the proposed Strategy, and some paths may be extended or upgraded through future funding opportunities.

The development and promotion of the strategy and its outcomes will increase awareness of the outdoor access and bring improvements in access to the Dundee area, whilst bringing support to other sustainable transport initiatives by linking in with local and regional public transport hubs and supporting the development and improvement of the network for active travel purposes.

Mitigation measures considered in the Environmental Report include:

- give consideration to the location of the habitats used by protected species and/or cultural important sites and select paths accordingly - alternative routes selected where necessary
- use promotional materials, signage and information to encourage sustainable use of paths and highlight sites of ecological or historical importance
- use promotional materials and police access to prevent conflict
- collect data on path usage and assess any disturbance or damage through regular path audits and visitor surveys
- encourage increased use of paths by legitimate users to discourage illegitimate use
- patrol and police access routes to deter illegitimate use
- select paths where land management conflicts and pressure on individual sites can be mitigated or avoided
- adopt waste management and maintenance strategies along access routes especially core paths
- use of improved specification and new materials to reduce long term maintenance of the expanding path network asset

Monitoring of the effects of implementing the Outdoor Access Strategy will be undertaken by regimes currently in place for monitoring the Public Open Space Strategy and the Single Outcome Agreement indicators. Information about Outdoor Access Strategy Outcomes will be collated annually and form part of an overall report on access related work across the Dundee City area, provided to the Local Access Forum at its AGM in April.

1.1.4. SEA activities to date

The SEA process began in September 2010 when a Screening Report was issued for consultation. Scottish Natural Heritage determined that the Outdoor Access Strategy had the potential to result in significant environmental effects. The both Historic Scotland and Scottish Environment Protection Agency determined that whilst the Plan may have positive environmental effects at the local level it was unlikely that there would be significant environmental effects with regards to their areas of interest.

A scoping report was issued in January 2011 and comments were received from the Consultation Authorities in February 2011. The main comments received from the Consultation Authorities are outlined in Table 2 below.

Table 2: Comments on the Scoping Report

Scoping Report	SNH	Historic Scotland	SEPA
Background Information	No comment	No comment	SEPA found the information provided in this section to be useful
Relationship with other plans and programmes	Provided a list of additional plans, programmes, policies and environmental objectives to be analysed for their relationship to the Outdoor Access Strategy and advised of superseded documents.	Commented that NPPG5 and NPPG18 were superseded by Scottish Planning Policy 23 Planning and the Historic Environment which in turn was superseded in February 2010 by Scottish Planning Policy (SPP). This list should also include Scottish Historic Environment Policy (SHEP) which outlines Scottish Minister's policies on the Historic Environment and is produced by Historic Scotland. Provided the key environmental protection objective of the legislation and policy framework i.e. 'to protect and, where appropriate, enhance the historic environment'.	SEPA note that a comprehensive list of the plans, programmes and environmental objectives that are to be analysed in the Environmental Report has been provided.
Current state	Suggested a baseline of	Requested that	Requested a summary of

Scoping Report	SNH	Historic Scotland	SEPA
of the environment	lengths of existing paths, cycle routes and equestrian routes data to assist in the prediction of the potential impacts. Suggested information about designated sites should include notified interest or conservation objectives. Suggested baseline information should include data on the use of existing access network. Suggested the report should include a description of the likely evolution of the environment without the strategy.	Category C(S) list buildings should be considered with A and B listed buildings. Provided sources of information for historic buildings gardens and landscapes.	the likely changes to the environment if the Strategy is not implemented be provided in the Environmental Report.
Scope of assessment and level of detail	Subject to specific comments, SNH is content with the scope and level of detail proposed for the Environmental Assessment.	HS is content with the scope and level of detail proposed for the Environmental Assessment, noting that in the screening process HS assessed that it would be unlikely for the strategy to have significant negative impact. Include comment on why historical environment was scoped in.	SEPA are content with the proposed scope of the assessment. Provide some further justification to why these topics can be scoped out rather than just referring to SEPA's opinion.
Mitigation	Framework should identify where mitigation is desirable.	The Environmental Report should provide information on the measures proposed to mitigate any significant environmental effects likely to arise through the implementation of the strategy. As you will be aware, mitigation may involve making changes to the strategy and/or developing more detailed mitigation	Where significant environmental effects are identified as a result of the assessment, the Environmental Report should clearly set out mitigation measures which are proposed to prevent, reduce and offset significant effects on the environment resulting from the implementation of the Strategy. These should follow the mitigation

Scoping Report	SNH	Historic Scotland	SEPA
		proposals to be implemented as the strategy is delivered. It would be helpful in the Environmental Report to clearly describe any changes made to the strategy as a result of the environmental assessment. It would also be helpful to identify who will be responsible for ensuring that any mitigation measures are taken forward as the strategy is implemented.	hierarchy (avoid, reduce, remedy or compensate). SEPA consider that mitigation is a crucial part of SEA in that it offers an opportunity to not only address potential adverse effects of a plan, but also to make a plan even more positive than it already may be (enhancement measures). One of the most important ways to mitigate significant environmental effects identified through the assessment is to make changes to the plan itself so that significant effects are avoided. The Environmental Report should therefore identify any changes made to the Strategy as a result of the environmental assessment. Set out all mitigation measures proposed in a way that clearly identified: (1) the measures required, (2) when they would be required and (3) who will be required to implement them.
Significant	Recommend specific reference to European Protected Species, maintaining links between features and national and local Biodiversity Action Plan (BAP) species/habitats. Figure 4.2, under Biodiversity, Flora and Fauna, needs to make clear the implications for the higher level designated areas. The baseline information will establish the number,	No comment	No comment

Scoping Report	SNH	Historic Scotland	SEPA
нероп	location, type of sites and conservation interest. For example, the potential effect of the strategy should ensure that the integrity of all internationally designated sites within or adjacent to the council boundary is protected and preserved. The strategy has the potential to create the conditions to improve health in Dundee and additional aspects could be included under Human Health in Figure 5.3. For example, a problem could be that the network does not meet the needs of people of all ages and abilities which would be a deterrent to encouraging people to be more active. Another example might be health walks which make an important contribution but may be vulnerable to reductions in resources. There are clear links to outcome Agreement such as intermediate outcome 3h which states that 'All Dundee children and young people have more active lifestyles'. While the Green Circular Route is an important resource and links important spaces there are likely to be other locations where paths have the potential for an adverse effect on sites of natural heritage interest.		

Scoping Report	SNH	Historic Scotland	SEPA
SEA Objectives	The environmental objectives of the strategy need to be established and reviewed against the SEA objectives for comparability.	No comment	SEPA supports the development of SEA objectives.
Assessment Methodology	The list of alternatives is noted but suggest there is scope to combine one or two to give clearer difference between options. The environmental objectives of the strategy need to be established and reviewed against the SEA objectives for comparability. Reasoning column to provide clearer explanations. Framework should identify where mitigation is desirable.	HS note that a matrix approach is proposed for the assessment (Figure 7.1). The use of the criteria for each of the environmental topics in column one should help focus the assessment. The inclusion of a column in the matrix for reasoning and additional comments will aid in identifying mitigation for any adverse effects identified. When monitoring the effects of the strategy, indicators chosen for the historic environment should reflect both the actions to be taken within the strategy and the potential significant effects identified in the course of the SEA.	The environmental assessment should be carried out on all aspects of the Strategy that are likely to result in significant environmental effects including objectives, policies and proposals/actions. SEPA notes that the assessment will be undertaken using a matrix and welcome the use of a column within the matrix to provide the reasoning for the scored impacts to help allow the Consultation Authorities to understand how the results of the assessment were reached.
Consultation period for the Environmental Report	SNH is content with the proposed 6 week consultation period	HS is content with the proposed 6 week consultation period.	SEPA is content with the proposed 6 week consultation period.

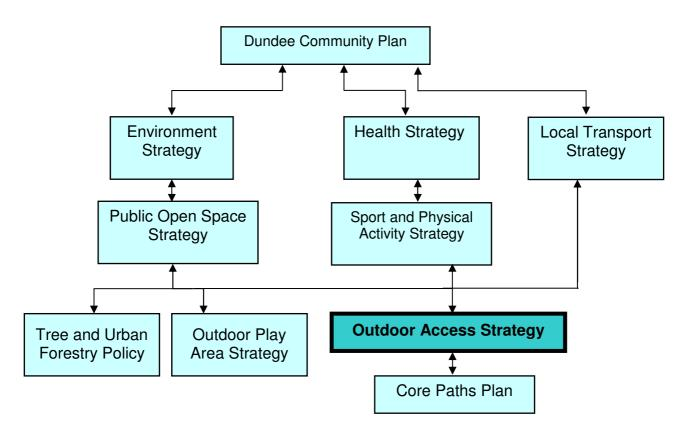
2. Plan context

2.1. Description of the Outdoor Access Strategy

The Land Reform (Scotland) Act 2003 established the right of responsible access to most of Scotland's outdoors. This right applies to people involved in non-motorised activities such as walking, cycling, horse riding and canoeing.

Dundee City Council is preparing an Outdoor Access Strategy which will direct outdoor access provision in Dundee. This is a major review of the City's 2005-2010 Access Strategy. Outdoor access includes all non--motorised travel, in and around our city and enjoying the outdoors in our green open space. This is often using paths through and linking our parks, woods and countryside, but also the active travel in built up areas between communities, their local facilities and work opportunities. The strategy aims to ensure socially inclusive, well planned outdoor which improves health, supports sustainable travel and improves quality of life. Dundee has many attractive open spaces throughout the city. Planning access to and through these spaces improves their benefit to our everyday lives and substantially contributes to 9 out of the 11 Outcomes of Dundee's Single Outcome Agreement (SOA).

The Outdoor Access Strategy sits in a hierarchy of strategies and plans to the Pubic Open Space Strategy with Dundee Tree and Urban Forestry Policy and the Dundee Play Strategy. These documents together guide Dundee agencies in use and provision of our green and open spaces.



The structure of the Outdoor Access Strategy follows its development. Consultation generated the Aims and Key Issues. The Aims have been arranged to explain their contribution to the Community Plan Key Themes and contribution to the outcomes of the Single Outcome Agreement. Key Issues have been listed under each of the Aims. Key

Actions have been developed to address the Key Issues and these Key Issues have been assessed for their environmental impact in Appendix B.

The Outdoor Access Strategy aims to deliver the following:

- 1. Dundee's greenspaces, waterways and built environment will create attractive corridors and recreational spaces for all to enjoy
- 2. Dundee's citizens will be aware of their access rights and their responsibilities under the Scottish Outdoor Access Code and use them appropriately
- 3. Dundee City Council will uphold its statutory requirements of the Land Reform (Scotland) Act 2003 by delivering its duties and using related powers
- 4. Dundee's citizens will be more active in their travel and recreation, with improved physical fitness and mental well-being
- 5. Dundee will have paths, cycleways and public spaces of the highest quality, which are accessible, safer, well maintained and fully used by all

Once the formal consultation is completed, and provided there are no outstanding objections, the Plan will be adopted by the Council. The Strategy will be published and will be available on the Dundee City Council website www.dundeecity.gov.uk/outaccess/ as well as in Libraries across the City. Rolling annual Action Plans will be prepared to ensure delivery of the strategy. The strategy will then be reviewed and updated every 5 years.

2.2. Relationship with other Plans, Programmes and Strategies

The Plan may influence and be influenced by a range of other plans, programmes and environmental objectives. A review of such documents was undertaken during the scoping stage of the SEA process and the findings were reported in the Scoping Report. Further analysis has taken place and recommendations have been made as to how the requirements of other plans, programmes and strategies and environmental protection objectives can be incorporated into the Outdoor Access Strategy.

The full analysis is available in Appendix A of this report. The key points from this analysis in relation to SEA objectives relevant to the Dundee Outdoor Access Strategy are:

Biodiversity, Flora and Fauna

In relation to biodiversity, flora and fauna the Nature Conservation (Scotland) Act 2004, which implements the EC Directives 92/43/EEC "the Habitats Directive" and 79/409/EEC "the Birds Directive", is of particular importance to the Dundee Outdoor Access Strategy. In this act a duty is placed on all public bodies to further the conservation of biodiversity. The Outdoor Access Strategy provides opportunities for habitat creation alongside new or improved paths, provides opportunities for local people to enjoy and appreciate local biodiversity in woodlands, at the coast or across meadows. The Strategy will also promote the value of our green spaces for education, interpretational events and practical conservation and ensures that these activities are accessible to everyone. Ultimately responsible use and volunteer support of green spaces help to discourage irresponsible access and help to retain local political interest and retain budgets for maintenance and enhancement.

Human Health

Implementation of Dundee Outdoor Access Strategy will contribute to increasing physical activity in green spaces which is accepted as having a significant role to play in improving physical health and mental wellbeing. This use of green spaces is recognised in Dundee's Joint Health Improvement Plan 2005-2008 and Sport and Physical Activity Strategy 2010-2015.

Material Assets

Council owned open spaces and owned and adopted paths are part of Dundee's asset management. Paths and open spaces whether council owned or not are part of the outdoor access and community assets for the city. Ensuring that these assets are linked meaningfully is the function of the Core Path Plan. Dundee Outdoor Access Strategy commits to maintaining and developing the asset.

Cultural Heritage

The Historic Environment is defined in Section 16(3) of the Public Appointments and Public Bodies etc. (Scotland) Act 2003 as "...any or all of the structures and places in Scotland of historical, archaeological or architectural interest or importance". Scottish Historic Environment Policy 1 (Section 2) builds on this definition by identifying that the historic environment encompasses built heritage features (ancient monuments, archaeological sites and landscapes, historic buildings, townscapes, parks, gardens, and designed landscapes as well as marine heritage) and the context or setting in which they sit, and the patterns of past use, in landscapes and within soil, and also in our towns, villages and streets. The historic environment also has less tangible aspects recognised as the historical, artistic, literary, linguistic and scenic associations of places and landscapes. Previous Outdoor Access Strategies have helped add to Dundee's cultural heritage with community art installations, historical trails and interpretational signs at local historical sites.

Landscape

A number of documents are relevant to the Outdoor Access Strategy which outline best practice in urban and landscape design. When implementing the Outdoor Access Strategy on the ground these National, Regional and Local guidelines should be followed, taking into account the appropriate sections from the Landscape Character Assessment. The Outdoor Access Strategy has the potential to create positive opportunities for the restoration of landscape features such as dry stone dykes and hedges in areas next to paths through external funding opportunities, and to ensure paths add to the landscape through good design. Interpretational information may be able to help people understand the landscapes around them.

2.3. Relevant aspects of the current state of the environment

Schedule 3 of the Environmental Assessment (Scotland) Act 2005 requires that the Environmental Report includes a description of "the relevant aspects of the current state of the environment and the likely evolution thereof without implementation of the plan or programme", and "the environmental characteristics of areas likely to be significantly affected". This section aims to describe the environmental context within which the Dundee Outdoor Access Strategy will operate and the constraints and targets that this context imposes on the strategy.

Topics scoped out of the environmental assessment

The topics of air, water, soil, climatic factors, and population were scoped out of the environmental assessment. The topics under SEPA's area of interest (air, water, soil, climatic factors) were scoped out due to their response to the screening stage of the SEA process. The local authority agreed with SEPA's comment that whilst there may be positive environmental impacts in these areas at the local level, it is unlikely that there would be a significant environmental impact. The local authority also decided to scope out population from the environmental assessment.

The main reason for scoping out these topics from the environmental assessment is that whilst there may be a general increase in path use due to increased promotion and signage, it is unlikely that this increase will be significant enough to impact upon air, water, soil, climatic factors and pollution. While a modal shift away from motorised transport would be highly beneficial, it is more likely this would be as a result of a radical transport strategy than an Outdoor Access Strategy.

The Historic Environment was scoped in to the assessment because Dundee's cultural heritage is seen as been valuable in promoting the city as a visitor destination. Local history has been the subject of local walking and cycling trails, and historical features including buildings, standing stones, graves and landscapes are spread through our green spaces, in which the Dundee Outdoor Access Strategy may impact. Inclusion also gives an opportunity to highlight the positive impact of improved access on the historic and cultural environment.

These topics may be scoped in to the SEA when it is reviewed alongside the Outdoor Access Strategy in the future. This could be due to the result of monitoring of the existing strategy, or to the inclusion of new actions in a future revision.

Biodiversity, Flora and Fauna

Dundee has several sites which are important for the conservation and protection of biodiversity. In particular, the Firth of Tay Estuary is a high quality site for biodiversity. A number of designations have been assigned to it along the Dundee City Council area.

The Local Plan for Dundee City identifies the following sites of importance for their biodiversity, flora and fauna, the boundaries of which can be seen in the Natural Heritage Sites map in Appendix D:

- 1 Special Area of Conservation (SAC) and Special Protection Area (SPA) site:
 - the Tay Estuary
- 2 Ramsar Wetland Sites:
 - Broughty Ferry Beach
 - Inner Tay Estuary
- 2 Sites of Special Scientific Interest:
 - Monifieth Bay
 - Invergowrie Bay
 - (also Fowlis Den Site of Special Scientific Interest which shares a boundary with the local authority area)
- 3 Local Nature Reserves (LNRs):
 - Broughty Ferry
 - Inner Tay Estuary
 - Trottick Ponds
- 49 Nature Conservation Sites
- 41 Community Wildlife Sites

A habitats and species survey carried out in 2000 found that Dundee has many seminatural woodlands, and grasslands with patches of relatively high local conservation value. There is great diversity in the types of woodlands, grasslands, tall herb and ephemeral vegetation communities, while other areas such as swamps, coastlands and heathland are sparse. Woodlands play a particularly important role in supporting Dundee's populations of red squirrels, bats, and a variety of birdlife.

In addition to these designated sites, there are other habitats within the Dundee City area that are important to wildlife and natural heritage. Of particular interest are the European Protected Species: bats, otters and dolphins.

The Bat Conservation Trust carried out surveys in Dundee in 2007 reported in Dundee City Bat Project Report. Volunteers of the Dundee Bat Group have continued to carry out surveys, and data will be used if disturbance to buildings or older trees is possible as a result access projects.

There are some locations in Dundee where otters may be present. Potential otter sites include the Trottick Ponds LNR and the Murroes Burn.

Over the last decade increasing numbers of dolphins have been visiting the River Tay in the summer months and dolphin watching is becoming a popular activity both on and offshore. It will be possible to carry out dolphin watching activities from some core paths, particularly Broughty Ferry Esplanade. Dundee City Council has entered into discussions with SNH and other relevant organisations to agree a dolphin watching policy. The agreed policy will be promoted to those using Broughty Ferry for launching.

Human Health

The strategy has the capacity to improve human health by providing facilities for increasing physical activity and improving mental wellbeing. Many people (64% 2003 figures) in Tayside do not meet the guideline daily minimum physical activity, and it is suspected that as health issues are particularly prevalent in Dundee (average life expectancy is only 76.6 years 2009 figures), local physical activity levels are probably correspondingly lower in the city.

Material Assets

Dundee has a large open space asset (1393 hectares, 22% of the area) and many well connected access routes including 82 Core Paths (total 181.8km) and some well promoted routes such as 2 National Cycle Network routes and the Green Circular. There are also 5 promoted cycle routes (16.5km) mainly off road. Routes at Camperdown Play Area, Trottick Ponds LNR, Broughty Ferry LNR, Templeton Art and Yellow Trails, Ninewells Arboretum and The Miley have been improved specifically to allow for wheelchair and/or push chair access. Many other routes through Parks are tarmac and are level providing excellent paths for wheelchair users. Water bodies of the Tay Estuary and Clatto Reservoir provide opportunities for canoeing and sailing.

A network of other paths through green spaces provides other routes for cycling, horse riding and walking. While there are no promoted bridleways, Templeton Woods, and Trottick Ponds are regular riding routes. While there are some paths in parks which are too steep for cyclists and have steps, all other paths are available to cyclists. Made paths through most parks total over 34.4km (quantified in Appendix E), but there are many,

many paths through pocket green spaces especially around housing, measurements of which have not yet been recorded.

Cultural Heritage

Dundee has a rich and varied cultural heritage and there are several areas where the historic environment has great significance. The Cultural Heritage Sites map in Appendix D gives an overview of the locations of Scheduled Ancient Monuments, Conservation Areas and Listed Buildings.

There are 14 Scheduled Ancient Monuments in Dundee. They cover a range of structures, from standing stones, souterrains and standing stones to forts and castles.

Many of the 17 Conservation Areas in Dundee relate to its industrial heritage, such as the Blackness Industrial Area, where there are a number of important mill buildings from Dundee's jute production, and the Trottick Mill Ponds area in the north of the city. The Broughty Ferry area is also important, both as an example of a fishing village and as an area where the wealthy owners of jute factories built mansion houses.

There are 82 Grade A Listed Buildings, 566 Grade B Listed Buildings and 247 Grade C(s) Listed Buildings in Dundee.

Historic parks and gardens are also an important part of the City's cultural heritage. The Dundee Public Open Space Strategy identifies several 'City Heritage Parks', including the Dighty Linear Park, The Law, Stobsmuir Ponds, the Firth of Tay Linear Park, Reres Hill, Dudhope Park, and Trottick Mill Ponds Local Nature Reserve. Heritage walking leaflets include Dundee Women's Trail, Dundee Railway Heritage Trail, and Broughty Ferry Heritage Trail.

Landscape

Dundee's landscape is constantly changing, with major redevelopments taking place in the City Centre, Waterfront, Whitfield, Hilltown and Lochee. These redevelopments will enhance opportunities for access and green corridors, and will assist in the creation of some of the aspirational links in the plan. There are also new developments taking place within the city and on the outskirts, which are changing the current landscape of the city. These include not only new buildings, but associated features, such as soft landscaping and sustainable urban drainage systems.

Dundee has a large number of parks and open spaces which contribute to its landscape. The Dundee Public Open Space Strategy identifies a hierarchy of parks within the City. This goes from Country Parks, City Heritage Parks and City Recreation Parks to Neighbourhood Parks and Local Parks and Open Spaces. At the top end of this hierarchy is Camperdown Country Park, which includes Clatto Country Park and Templeton Woods. The City Recreation Parks are parks which offer places for sport, recreation, play, or just somewhere to walk or sit. Caird Park, Dawson Park, Baxter Park, Balgay Park, South Road Park, and the Broughty Ferry Esplanade and Beach. There are three areas in Dundee which have the designation of Gardens and Designed Landscapes. These are Balgay Park, Baxter Park, and Camperdown House. The design of these and other parks utilise path routes and features controlling views and structuring planting layout.

The coastal landscape is an integral part of Dundee's setting and character. Some is natural or semi-natural e.g. Riverside Nature Park, Grassy Beach, Broughty Ferry Dunes.

Some is developed e.g. city centre developments and Port Authority area. The path along the coast and at the Waterfront makes the connection between the town and the Tay

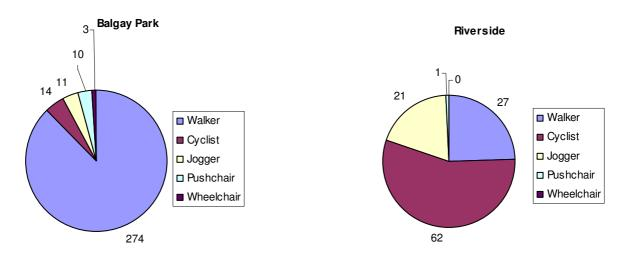
Countryside areas lie to the north and west of the city, and although there are housing developments underway or planned for these areas, the countryside feel of these areas is still important.

Current trends relating to the use of paths and green spaces in Dundee

Signposted and promoted path networks include the Dundee Green Circular (circumnavigates Dundee) Dundee Greenways West (City Centre to Green Circular via Balgay Park, Ninewells Hospital and South Road Park) and East (City Centre to Green Circular via University of Dundee (Gardyne Road Campus) and Dawson Park).

A recent 'Get Active Getting There' project by Sustrans increased the network of signposted and promoted paths in the West of Dundee. As part of the project a survey of two of the paths in the area was undertaken, over a 4 day period in March 2007. The paths are quite different in their use and provide a background of the type of use that core paths might receive. **Diagram 1** below shows the daily average of the number of people using both of the paths by type of activity undertaken.

Diagram 1: daily average of number of people using paths by activity type



The path in Balgay Park has been used by walkers for many years. As part of the Dundee's Greenways project it was signposted and resurfaced in August 2006. This allowed cyclists to use the route as well as walkers. In comparison the path along Riverside Drive, is a well-established cycle route popular with commuters and has an ongoing programme of surface upgrading. In Balgay Park 50% of the respondents said that they used the route daily throughout the year, whereas at Riverside 33% said they used the route daily in the spring and summer and 20% said they used the route daily in the autumn and winter.

Peoples journey purpose (**diagram 2**) and reasons for using that particular path (**diagram 3**) reinforce the view that the Riverside path is well used by commuters, whilst the Balgay path is used more for recreational purposes.

In both cases just over 25% of the respondents were aware of recent path improvements and only 3% said that this had encouraged them to use the route more often.

Diagram 2: Sustrans survey of path users - journey purpose

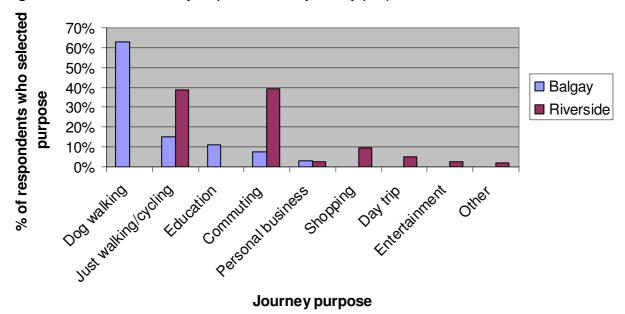
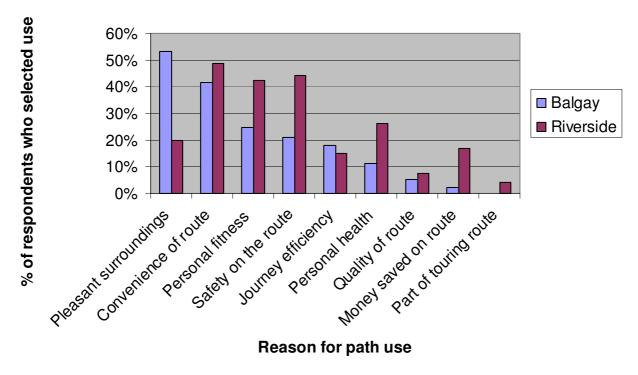


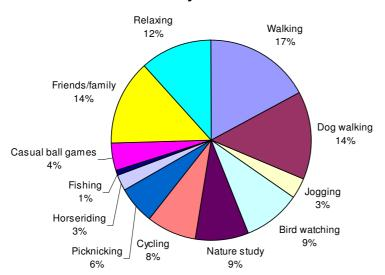
Diagram 3: Sustrans survey of path users - reason for path use



Longer term monitoring has been carried out at Templeton Woods. An interviewquestionnaire survey of visitor numbers, demographics and opinions has been carried out in 2001, 2006 and 2010 by Dundee City Council.

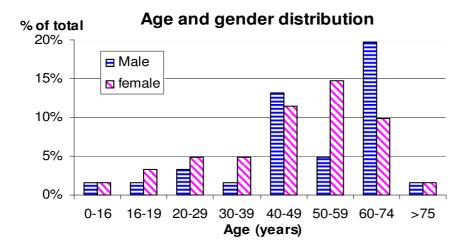
Diagram 4: Templeton Woods survey of path users - reason for use

Activity distribution



Individual respondents may have indicated more than one activity.

Diagram 4: Templeton Woods survey of path users - age and gender distribution



Templeton Woods has been a resource for outdoor recreation for many years. This is reflected in the survey, with many regular long term visitors. Many have been visiting the woods for several decades; the longest reported times since first visit were fifty-six years, by a man using the woods for mountain biking and a dog-walker who has been visiting for 60 years. The period of time since first visit averaged 14 years the same as 2006.

Most visitors stay in the woods for 1-2 hours, only 3/61 respondents stayed for less than 30 minutes, 3 stayed for more than 2 hours. The average time spent in the woods is 71 minutes (80 minutes in 2006).

There has been regular management of the woods for decades, and periods of investment in the path network, including through the Manpower Services of the 70's and 80's and more recently through Forestry Commission funding. This investment includes the installation of automatic visitor counters, which will assist with the monitoring of access here, and identify trends in visitor numbers, similar to the figures from the Green Circular.

Counter Data
Country Park

Camperdown Country Park Entrance vehicle counter

224,000 average annual inward vehicle movements (Sep 2007- Feb2011)

626 average daily inward vehicle movements (Sep 2007- Feb2011)

4180 highest daily inward vehicle movement (4th Sep 2010)

Templeton Woods Car Park cycle and vehicle counter

98.5 average daily inward vehicle movements (Mar 11 - Aug 11)

200 highest daily inward vehicle movements (22 Jun 2011)

Templeton Woods Counter

7.4 average daily horse movements (14/4/11 - 25/6/11) High 39 on 17/6/11

144 average daily walker movements (6/5/11 - 25/6/11) High 348 on 17/6/11

19.9 average daily cycle movements (14/4/11 - 25/6/11) High 77 on 22/4/11

Green Circular Riverside Cycle counter

94 average daily cycle movements (15/2/11 - 25/8/11) High 178 on 3/8/11

34,000 estimated annual cycle movements

2.4. Environmental Problems

Schedule 3 paragraph 4 of the Environmental Assessment (Scotland) Act 2005 requires that the Environmental Report includes a description of existing environmental problems, in particular those relating to any areas of particular environmental importance. The purpose of this section is to explain how existing environmental problems will affect or be affected by the Dundee Outdoor Access Strategy, and whether the Strategy is likely to aggravate, reduce or otherwise affect existing environmental problems. Relevant environmental problems are summarised in **Table 4**.

Table 4: Environmental problems relevant to the Outdoor Access Strategy

Problem Problem	Supporting data	Implications
Biodiversity, flora and fau	na	
Promotion and signposting of paths may increase visitor numbers to environmentally sensitive sites	SNH	Mitigation may be required to avoid disturbance and habitat damage.
Potential for disturbance to the Firth of Tay Natura site	SNH	Access to the water by crafts may disturb biodiversity at the water's edge and in deeper water. Mitigation may be required.
Potential for disturbance to European Protected Species e.g. otters, bats	SNH Tayside BAP	Where disturbance to protected species is perceived, action will be required and approved by SNH.
Threat of invasive weed species, particularly along riparian routes.	SNH	Invasive plant species will compromise pleasant access experience and biodiversity. Action to control will be required where there is a problem.

Problem	Supporting data	Implications
Unauthorised or illegal access using motorised forms of recreation, damaging sites and features.	Problems at Camperdown tackled through Police initiative.	Reduces visitor experience as well as disturbing wildlife and ripping up habitats.
Potential for disturbance and damage to natural heritage sites	Green Circular Route Audits Green Circular Maintenance Policy	Mitigation may be required to avoid disturbance and habitat damage.
Human Health	Waintonando F dilay	
Conflict between users People not using green	Complaints received Health surveys	Increases stress of visitors and puts people off revisiting. Health problems linked to
spaces and remain inactive with poor health.	Tieaiiii surveys	inactivity remain prevalent.
Material Assets		
Wear and erosion of paths	Green Circular (and other) Route Audits	Paths become un welcoming or impassable by target users.
Path network underused	Visitor Surveys	Asset is under utilised.
Cultural Heritage		
Promotion and signposting of paths may increase visitor numbers to areas important for their historic features	Historic Scotland Arts Heritage Section within Dundee City Council	Mitigation may be required to avoid disturbance and physical damage.
Potential for disturbance and damage to cultural heritage sites	Green Circular Route Audits	Mitigation may be required to avoid disturbance and damage.
Landscape		
New paths and infrastructure could reduce visual amenity of landscapes.	Landscape Design Team within Dundee City Council Dundee TWIG	The strategy area contains areas of local landscape and amenity significance. These are also locations which are likely to be desired for developing access, such as Riverside, Dundee Law and could be affected by path networks, their longer term maintenance and associated infrastructure.
Increased use could reduce visual amenity of landscapes.	SNH	The strategy has the potential for higher environmental impact if access is increased in more sensitive sites.

Problem	Supporting data	Implications	
		Certain attractive areas can be particularly sensitive to this through disturbance.	
Potential for cumulative effects of increased use of paths networks.	SUSTRANS active survey of South West Dundee	Mitigation may be required.	
	Green Circular Route Audits		
Mitigation is described in section 3.5			

2.5. Likely evolution of the environment without the Dundee Outdoor Access Strategy

The SEA process is designed to identify what impacts the adoption of the Strategy to have on the environment. The SEA Directive also requires that the evolution of the environment in the absence of the Strategy is examined.

Without the Dundee Outdoor Access Strategy, access development will have no city wide direction. This could lead to:-

- Losing opportunities for developing access (such as Aspirational Core Paths)
- Losing opportunities for linking infrastructure development to community need, and the creation of poorly linked new settlements
- Failure to fund projects because of lack of evidence of need
- Damage to habitats through lack of well assessed new routes
- Damage to historic sites as visitors make their own paths to sites
- Disturbance to ground nesting birds by dogs and walkers
- Disturbance to dolphins and birds of the Tay by jet skiers
- Deterioration of the path network asset
- Losing opportunities for promoting access opportunities
- Consequently reduced physical activity in our community.

Outdoor access would continue, but would not be proactively managed.

2.6. SEA Objectives

The following SEA objectives have been included as measures against which the environmental impacts of the Dundee Outdoor Access Strategy will be assessed.

Biodiversity, Flora & Fauna

- To maintain and enhance biodiversity, flora, and fauna
- To avoid damage or disturbance to European Protected Species and provide positive opportunities.
- Provide appropriate opportunities for people to come into contact with and appreciate wildlife and wild places

Human Health

Provide opportunities for healthy outdoor activities

Material Assets

- Improve path provision
- Maintain paths and green space

Cultural Heritage

- To conserve and where appropriate enhance the historic environment and cultural heritage
- Promote access to the historic environment

Landscape

- To maintain and enhance the quality of landscapes and townscapes.
- To improve the quality of surroundings

3. Assessment of environmental effects and measures envisaged for prevention, reduction and offset of significant adverse effects

3.1. Alternatives to which SEA was applied

The SEA Directive and the Environmental Assessment (Scotland) Act require the Environmental Report to consider the impacts of alternatives to the proposed plan. The SEA Directive and the Environmental Assessment (Scotland) Act require the Environmental Report to consider the impacts of alternatives to the proposed plan. While Local Authorities are not required to produce Outdoor Access Strategies, a strategy is seen as good practice.

There are some alternatives to the strategy:-

- Do not produce and use a new Outdoor Access Strategy. Unlike the Core Path Plan, there is no legislative requirement to produce an Outdoor Access Strategy. Without a strategy, the development of access is not cohesive and longer term planning is difficult.
- Continue using the 2005-2010 Outdoor Access Strategy. This alternative is outdated. Most of the actions from the 2005 Dundee Outdoor Access are complete or have been realise to be impractical. Since the 2005 strategy, the Core Path Plan has been produced and the Local Community Plan has been revised, other opportunities have been identified.
- Prepare a minor revision or supplement to the 2005-2010 Outdoor Access Strategy. This alternative still relies too heavily on out dated information.
- Change the emphasis of the strategy. The Outdoor Access Strategy looks at outdoor access in the widest sense possible for Dundee. Alternatively strategies could be developed for different users (eg a cycling strategy) or access in and around different wards or communities. A single source framework has been proven to work well in Dundee, with the previous access strategy.
- Contribute to a Regional Access Strategy. Dundee could team up with neighbouring authorities to produce a strategy covering a wider area. Dundee is an urban area with significantly different community needs to its neighbours, where the majority of open space is local authority owned. A strategy for the city best serves our citizens.

Alternatives to the content and proposals contained within the Strategy have also been considered as part of the Strategy development, and been assessed through the matrix in Appendix B.

3.2. Assessment Methods

The reasonable alternatives described above have been assessed against the range of environmental issues set out in Schedule 3 of the Environmental Assessment (Scotland) Act 2005. Comments from the Consultation Authorities (SNH, SEPA, Historic Scotland) have been taken into account regarding the methods, scope and level of detail in this Environmental Report.

The Key Issues have been assessed for their impact.

Table 5 gives an example of the framework drawn up for this assessment.

Table 5. Framework used to assess the Dundee Outdoor Access Strategy

Table 5. Framewor				Solialegy
Aim 1:	Extend the multi use path	Key Issue 1b Reducing barriers to	Key Issue 1c Infrastructure – Seating, signage,	
Dundee's greenspaces, waterways and built environment will create attractive corridors and recreational spaces for all to enjoy	network through green spaces including access to the Dighty at Linlathen.	access. Paths need upgraded to accommodate a wider variety of users.	paths, lighting as appropriate and opportunities to improve need to be identified. Public art and interpretation make the outdoors more appealing.	
SEA Topic and critera	Impacts			Reasoning
Biodiversity, Flora & Fauna				
Avoid harm to protected species	0	0	0	The wildlife impact of path construction will be minimal, through consultation with Countryside Rangers. New paths will increase use of green spaces, but this will be focused on the paths, avoiding any delicate habitats.
Conserve and enhance natural / semi-natural habitats	0	0	+	The wildlife impact of path construction will be minimal, through consultation with Countryside Rangers.
Avoid damage to wildlife and geological sites designated for their conservation interest	0	0	0	The wildlife impact of path construction will be minimal, through consultation with Countryside Rangers.
Provide opportunities for people to come into contact with and appreciate wildlife and wild places.	++	++	++	Signage will improve understanding.
Human Health				
Provide opportunities for healthy outdoor activities	++	++	++	More people using green spaces for active recreation will improve more people's health and wellbeing.
Material Assets				
Maintain paths and green space	-	++	-	While good specification paths take little maintenance, new paths and infrastructure will add increased burden on maintenance budgets, which will bee protected.
Improve path provision	++	++	++	Path improvement will add to the asset.
Cultural Heritage				
	0	0	+	The cultural impact of path construction will be minimal, through

				consultation with museum staff. New paths will increase use of cultural spaces, but this will be focused on the paths, avoiding any delicate areas. Signage will improve understanding.
Landscape				
	+	+	+	

Key

++/+ significant/minor positive environmental effects
--/- significant/minor negative environmental effects

o no significant environmental effects? uncertain environmental effects

Duration of effect =

LT (long term), MT (medium term), ST (short term), perm (permanent), temp (temporary)

3.3. Summary of the assessment of the Dundee Outdoor Access Strategy

The Dundee Outdoor Access Strategy was assessed using the framework shown earlier. A summary of the assessment findings is shown in **Table 6**, and the full findings are shown in **Appendix B**.

Table 6. Summary of assessment findings

Topic	SEA	Likely significant	Comments
	Objectives	impact	
Biodiversity, Flora & Fauna	To maintain and enhance biodiversity, flora, and fauna	Positive	In general the plan promotes access to areas of natural heritage importance, as these tend to be popular places for people to visit.
	To avoid damage or disturbance to		Interpretation, leaflets or boards, explaining and promoting responsible use of the path network and surrounding areas will be encouraged.
	European Protected Species and		Policies on protected species, e.g. dolphin watching, will be promoted.
	provide positive opportunities.		Opportunities for habitat enhancements alongside core paths will be sought to develop wildlife corridors.
			Appropriate assessments will be undertaken where required before adopting aspirational core paths.
			The majority of the paths exist and are already popular.
			Access to natural heritage sites will be monitored.
Human Health	Provide opportunities for healthy outdoor activities	Positive	The Outdoor Access Strategy includes many actions which should make a healthy, active lifestyle available to everyone.
Material Assets	Maintain paths and green space	Positive	Path infrastructure is straight forward to maintain, especially if they are built to a high quality.
	Improve path provision		The strategy provides for the increase in the material asset.

Cultural Heritage	To conserve and where appropriate enhance the historic environment and cultural heritage To promote access to the historic environment	Positive	The Strategy promotes sites of cultural heritage, but also to takes into consideration land management and negative environmental impacts. The plan will promote responsible access to places of cultural and historic significance. Potential to explore promotion of cultural heritage of path networks and associated sites through the arts e.g. drama, sculpture, poetry. Access to cultural heritage sites will be monitored.
Landscape	To maintain and enhance the quality of landscapes and townscapes. To improve quality of surroundings	Positive	Positive opportunities exist to improve access to a variety of landscapes and townscapes via core paths. There is also potential to introduce landscape features which compliment, or add interest to, the setting. There is potential that with increased use there could be an increase of litter and graffiti along Core Paths. The Strategy includes the promotion of the Outdoor Access Code. With enforcement of laws and management rules, anti social behaviour should be controlled.

3.4. Assessment of alternatives - cumulative and synergistic effects

As the above assessment shows, there are very few individual environmental impacts that are likely to arise as a result of adopting the proposed Outdoor Access Strategy. A further assessment of the cumulative impact of the Outdoor Access Strategy itself is shown in **Table 7**, where each of the criteria used for including policy actions have been checked for compatibility with SEA topics and the interrelationship of SEA topics.

Table 7: Potential cumulative impact of the Dundee Outdoor Access Strategy

SEA Topic	Outdoo	r Access S	trategy Aim	IS		Potential
•	 Dundee's green spaces, waterways and built environment will create attractive corridors and recreational spaces for all to enjoy. Dundee's citizens will be aware of their access rights and responsibilities under the Scottish Outdoor Access Code and use them appropriately. Dundee City Council will uphold its statutory requirements of the Land Reform (Scotland) Act 2003 by delivering its duties and using related powers. Dundee's citizens will be more active in their travel and recreation, with improved physical health and mental wellbeing. Dundee will have paths, cycleways and public spaces of the highest quality, which are accessible, safer, well maintained and fully used by all. 			cumulative impact of the CPP		
	1.	2.	3.	4.	5.	
Biodiversity etc	+	+	+	0	+	neutral/ positive
Human Health	+	+	+	+	+	positive
Material Assets	+	+	+	+	0	positive
Cultural Heritage	+	0	+	+	0	neutral/ positive
Landscape	+	+	+	+	+	positive
Interrelation- ship	+	+	+	+	+	positive

It is possible that the effect of any impacts that do arise may become increasingly significant when combined with other factors.

The Strategy is likely to raise awareness of sites of historic and natural heritage and may increase footfall and could add to the numbers of people already drawn to these sites through other activities to promote such sites e.g. the Dundee Roots festival, Countryside Ranger events. It is not likely that the cumulative and synergistic impacts of such promotion will be significant.

The development and promotion of the Strategy as a whole will increase awareness of the path network and may bring improvements in access to the Dundee area through linking with other local and national strategies and programmes, including sustainable travel networks and hubs. As long as the routes are assessed in line with the Strategy objectives, these will only have beneficial impacts.

Table 8: Potential cumulative impact of the Dundee Outdoor Access Strategy Alternative Actions

SEA Topic	Outdoor	Access Stra	ategy Aims			Potential
	 Outdoor Access Strategy Aims Dundee's green spaces, waterways and built environment will create attractive corridors and recreational spaces for all to enjoy. Dundee's citizens will be aware of their access rights and responsibilities under the Scottish Outdoor Access Code and use them appropriately. Dundee City Council will uphold its statutory requirements of the Land Reform (Scotland) Act 2003 by delivering its duties and using related powers. Dundee's citizens will be more active in their travel and 			cumulative impact of the CPP		
	recreation, with improved physical health and mental wellbeing. 5. Dundee will have paths, cycleways and public spaces of the highest quality, which are accessible, safer, well maintained and fully used by all.					
	1.	2.	3.	4.	5.	
Biodiversity etc	0	+	+	O	+	neutral/ positive
Human Health	+	o	+	+	+	positive
Material Assets	+	0/+	+	0	0	neutral
Cultural Heritage	0	O	+	O	O	neutral
Landscape	+	+	+	0	0	neutral/ positive
Interrelation- ship	+	0	+	0	0	neutral

The alternative Actions which have been considered have less positive impact and therefore are less desirable and should not be adopted by the strategy.

3.5. Measures envisaged for the prevention, reduction and offsetting of significant adverse effects

Schedule 3 paragraph 7 of the Environmental Assessment (Scotland) Act 2005 requires an explanation of "the measures envisaged to prevent, reduce and as fully as possible offset any significant adverse effects on the environment of implementing the plan or programme." **Table 8** sets out any environmental problems that are likely to remain on implementation of the Strategy and summarises proposed measures for the prevention, reduction and offset of significant adverse effects.

Table 8. Measures envisaged for the prevention, reduction and offsetting of any significant adverse effects

SEA issue	Existing problem?	Impact of PPS	Proposed measures for the reduction/prevention and offset of significant adverse effects
-----------	-------------------	---------------	--

SEA issue	Existing problem?	Impact of PPS	Proposed measures for the reduction/prevention and offset of significant adverse effects
Biodiversity, flora and fauna	Yes: People enjoy coming into contact with wildlife and wild places, but do not always think of the consequences of their actions and they could potentially disturb European Protected Species or cause damage to sites such as the Firth of Tay Ramsar site.	Potential for slight negative impact	Consider the location of the habitats used by protected species and select paths accordingly -alternative routes selected where necessary. Proposed Action 1E Use promotional materials to encourage sustainable use of paths and highlight sites of ecological importance. Proposed Actions 2B and 5D Monitor importance sites including the Tay Estuary for irresponsible access. Proposed Action 5C
Biodiversity, flora and fauna	Yes: problems of illegal use of motorbikes etc in green spaces around the north of the City.	Mainly neutral impact	The removal of barriers along routes may increase motorbike use; however, the improvement of sites to encourage legitimate access should discourage illegitimate users. Proposed Action 5A
Human Health	Yes: conflict between users increases with increased use.	Potential for negative impact	Promote and enforce regulations such as the Land Reform Act and Dangerous Dogs Act. Proposed Actions 2B and 3B
Material Asset	Yes: Cumulative effects of increased use of paths networks.	Potential for negative impact	Use improved materials and specification to ensure increased durability of path infrastructure. Proposed Action 5E Carry out regular path condition audits. Proposed Action 1D
Cultural	Yes: People enjoy	Potential for	Use promotional materials to

SEA issue	Existing problem?	Impact of PPS	Proposed measures for the reduction/prevention and offset of significant adverse effects
Heritage	visiting sites of cultural and historic importance, but do not always think of the consequences of their actions and they could potentially cause damage to sites and features.	slight negative impact	encourage sustainable use of paths and highlight sites of cultural importance. Proposed Actions 4J and 2B When selecting core paths use criteria that helps to avoid or mitigate potential land management conflicts and pressure on individual sites. Proposed Actions 1E Monitor importance sites for irresponsible access. Proposed Action 5C
Landscape	Yes: People enjoy visiting sites of high landscape value, but do not always think of the consequences of their actions and they could potentially cause damage to sites and features.	Potential for slight negative impact	Opportunity to implement the reinstatement of valued features such as walls and hedges alongside core path networks. Monitor importance sites for irresponsible access. Proposed Action 5C
Landscape	Yes: Litter and dog waste can be a problem along some paths	Slight negative impact	Promote and enforce regulations such as the Land Reform Act and Parks Management rules. Proposed Actions 2B and 3B
Landscape	Yes: Cumulative effects of increased use of paths networks.	Slight negative impact	Further assessment and ongoing monitoring will be required. Proposed Action 1D

4. Monitoring

Section 19 of the Environmental Assessment (Scotland) Act 2005 requires the Responsible Authority to monitor significant environmental effects of the implementation of the Plan, Policy or Strategy. This must be done in such a way as to also identify adverse effects and to take appropriate remedial action. Unforeseen effects (positive and negative) may be identified through future studies and surveys and these will be incorporated into future revisions.

Monitoring of the effects of implementing the Outdoor Access Strategy will be undertaken by the Outdoor Access Strategy Steering Group and Dundee Local Access Forum. Further monitoring information may come from regimes currently in place for local authority infrastructure and maintenance through routine monitoring by the environmental authorities. Information about management, maintenance and development of core paths will be collated annually and form part of an overall report on access related work across the Dundee City area.

Developing and implementing the Dundee Public Open Space Strategy (of which the Outdoor Access Strategy is an appendix) is an action within Dundee's Single Outcome Agreement (SOA) Delivery Plan (see Intermediate Outcome 11f 'An attractive and sustainable natural environment'). A related performance indicator on the "reported public satisfaction levels with local environment and facilities" is also included. Performance is monitored using the Online Plan and Performance Monitoring database. Six monthly progress reports on SOA delivery are submitted to the Dundee Partnership Management Group including its partners in the Scottish Government. An SOA Annual Performance Report is prepared and presented to Committee for approval, then submitted to the Scottish Government in September.

Specific monitoring activities will include, but will not be restricted to:

- Unadopted Core Path surveys carried out by the Environment Dept and path network volunteers including: numbers of people on the route, path and verge condition, sufficiency of signage, and any barriers on the routes.
- Adopted path surveys carried out by the Planning and Transportation Dept
- Bridge surveys carried out by the Planning and Transportation Dept
- Red squirrel surveys conducted by the Countryside Ranger Service
- Bat surveys conducted by the Bat Conservation Trust
- Other relevant natural and cultural heritage surveys
- Health Surveys by NHS
- Visitor Surveys and counter data
- Land Reform Scotland Act monitoring for Scottish Government
- Dundee Census as reported in About Dundee
- Invasive Species surveys, especially of Giant Hogweed along the Dighty Burn

5. Next steps

The Draft Outdoor Access Strategy is to be prepared by <u>February 2008</u>; it is then to be made available for formal consultation alongside the Draft SEA. The consultation period will be at least 6 weeks. The plans will be made available for inspection on the Dundee City Council Website during this period and libraries. After this consultation period the Strategy and accompanying SEA will be adopted by Dundee City Council provided that there are no outstanding objections.

The Outdoor Access Strategy will be subject to review in 5 yearly reviews. This will provide an opportunity to develop the plan and to reflect upon the findings of the SEA and environmental monitoring.

The anticipated milestones in the development of the Dundee Core Paths Plan and its SEA, and the dates when these are expected to be completed are:

- <u>February 2008</u> Completion of the Draft Outdoor Access Strategy and Environmental Report
- April 2008 Confirmation from Council Committee to begin formal consultation
- May 2008 Formal Consultation begins
- August 2008 Formal Consultation ends
- To be confirmed Publication of the Dundee Outdoor Access Strategy 2012-17 and SEA statement

Appendix A: Links to other PPS and environmental objectives

Name of PPS /environmental protection objective	Main requirements of plan/ programme/ objective	How it affects or is affected by the Dundee Outdoor Access Strategy 2011-17
A Liveable City, Dundee Outdoor Access Strategy 2005-2010.	A framework for the future planning, development and management of outdoor access within Dundee.	It will be superseded by the Dundee Outdoor Access Strategy 2012-17.
Dundee Core Path Plan	Required by Land Reform Act 2003, the plan protects and promotes access routes across the city.	The Core Path Plan delivers some of the outcomes of the Outdoor Access strategy.
Dundee Public Open Space Strategy 2008	The strategy provides a framework for the management of Public Open Space in Dundee. Now a requirement of Scottish Planning Policy	Supports the development of an Access Strategy and for actions relating to green networks and access routes
Dundee Local Plan, 2005	Sets out the statutory development plan land use planning policies and proposals at local level.	The Outdoor Access Strategy will influence the local plan land use and development policies and proposals in relation to outdoor access, and sustainable transport.
Dundee Partnership Environment Strategy, 2007	Setting an agenda for embedding an environmental agenda through the cross cutting theme groups of the Dundee Partnership	The Outdoor Access Strategy will help to deliver a number of actions highlighted across the Partnership Strategy themes.
Dundee Single Outcome Agreement	The Dundee SOA sets out the joint commitment between the Dundee Partnership and the Scottish Government to the delivery of an agreed set of outcomes for Dundee.	The Outdoor Access Strategy aspires to contribute to 9 out of the 11 Outcomes of Dundee's Single Outcome Agreement (SOA).
Angus Core Path Plan 2010	Required by Land Reform Act 2003, the plan protects and promotes access routes across Angus.	The Outdoor Access Strategy will have to ensure cross boundary routes are continuous, and liaison with neighbours is considered.
Perth and Kinross, Core Path Plan 2008	Required by Land Reform Act 2003, the plan protects and promotes access routes across Perth and Kinross.	The Outdoor Access Strategy will have to ensure cross boundary routes are continuous, and liaison with neighbours is considered.

Name of PPS /environmental protection objective	Main requirements of plan/ programme/ objective	How it affects or is affected by the Dundee Outdoor Access Strategy 2011-17
TACTRAN Regional Transport Strategy	Sets short, medium, and long term vision and objectives for transport delivery in the Tayside and Central area, aspiring to develop an integrated and sustainable transport system which is accessible to all.	Promotes sustainable travel choices of walking and cycling, including cross boundary links and travel to work areas.
Tayside Landscape Character Assessment- Scottish Natural Heritage 1999	Classifies landscapes into general types to enable better understanding of them and their better conservation, restoration, management and enhancement.	Supports the preparation of countryside recreation and access strategies for the different landscape types.
Tayside LBAP	Supports local biodiversity whilst contributing to conservation and enhancement of UK biodiversity priorities. Provides a long-term plan for the support of Tayside's wildlife and habitats.	Identifies at risk local species and habitats to be protected and enhanced within the Tayside Region.
PAN 65	Provides advice on the role of the planning system in protecting and enhancing existing open spaces and providing high quality new spaces.	Linking access routes to the quality and accessibility of Open Space
Nature Conservation (Scotland) Act 2004	Sets out measures to conserve biodiversity and to protect and enhance the biological and geological natural heritage	Identifies species, habitats and designations which are protected.
EU Birds and Habitats Directives 1992	Sets outs Europe's Nature Conservation policies, listing species and habitat types which are protected across Europe.	Identifies species and habitats for which legal protection applies.
The Offshore Marine Conservation (Natural Habitats, &c.) Regulations 2007	Ensures that activities in maritime seas (12-200 miles from the coast) are consistent with those permitted in the EU Birds and Habitats Directives.	Activities 12 miles from coast may be influenced by action or craft launched from Dundee.

Name of PPS /environmental protection objective	Main requirements of plan/ programme/ objective	How it affects or is affected by the Dundee Outdoor Access Strategy 2011-17
Designing Places: a policy statement for Scotland (Scottish Executive 2008)	A general statement setting out the aspirations for urban design and to demonstrating how design can contribute to the quality of our lives.	Guides urban design to ensure welcoming, safe and sustainable environments.
European Protected Species, Development Sites and the Planning System: interim guidance for local authorities on licensing arrangements (October 2001)	Provides guidance where European Protected Species (including Dolphins, bats and otter) are present. Structures the licensing system to ensure wildlife on development sites are treated professionally.	Experts will be required to advise planners and developers in the conservation of European Protected Species.
Scottish Rural Development Programme 2007-2013	A programme of economic, environmental and social measures, worth some £1.5 billion, designed to develop rural Scotland	An important source of funding for access and related improvements, progressing government targets.
Scottish Planning Policy 2010	Advises on Government policy for Development Plans including provision of open space and physical activity.	Confirms that access rights are material considerations in determining planning applications. Outlines the role of local authority in safeguarding archaeological and natural heritage whilst developing its use for education and recreation.

Appendix B: Full assessment results

This section gives the full assessment of the Dundee Outdoor Access Strategy against SEA criteria by Strategy Actions and Key Issues. Relevant Key Issues are grouped as they are in the Strategy within each Aim. An assessment is made of whether or not the SEA criteria are met, an explanatory comment is also provided on each SEA objective.

Proposed	Action 1A	Alternative to 1A	
Aim 1:	Extend multi use	Retain current	
Dundee's greenspaces, waterways and built environment will create attractive corridors and recreational spaces for all to enjoy	path network, prioritised by the Core Path Plan, new housing and road development and consultation. Complete Core Path 22	path network without extension	
SEA Topic and criteria	Impacts		Reasoning
Biodiversity, Flora & Fauna			
Avoid harm to protected species	-/+	0	Most of the habitats in Dundee (except the Tay Estuary) are urban and relatively robust. However, impact of
Conserve and enhance natural / semi-natural habitats	-/+	0	path construction on protected species will be avoided if possible. If unavoidable, mitigation hierarchy actions will be agreed. Habitat damage
Avoid damage to wildlife and geological sites designated for their conservation interest	-/+	+	will be localised, and opportunities for habitat improvement will be taken. Use of green spaces will increase, but the paths will aim to avoid delicate
Provide opportunities for people to come into contact with and appreciate wildlife and wild places.	++	-	habitats. The reduced intervention alternative would have less positive and/or negative impacts on biodiversity (although some locations may remain undisturbed), but would reduce the accessibility of green spaces and reduce the potential contact and appreciation possible.
Human Health Provide expertunities for			Extending the path network allows
Provide opportunities for healthy outdoor activities	++	0	more people to use green spaces for active recreation improving more people's health and wellbeing.
Material Assets			
Maintain paths and green space	+	0	While extending the path network increases maintenance needs,
Improve path provision	++	-	improved design and materials extends life spans (requires Action 5E)
Cultural Heritage			
Protect historic buildings, archaeological sites and other culturally important features in both urban and rural settings	-/+	0	Construction design will ensure there is no localised impact on heritage sites. New paths and facilities should encourage visitors to respect and local sites, steering access to less sensitive
Support the positive management of cultural heritage resources	+	0	areas.
Landscape Protect and enhance the			Dath and furniture design by our
landscape and townscape, particularly in designated areas	0	0	Path and furniture design by our Landscape Architects will aim to fit and enhance the visual environment. Increased well designed local access
Improve satisfaction of people with their neighbourhoods as places to live	++	-	will improve perceptions of local neighbourhoods (not if Alternative 1A in implemented). Litter and graffiti may increase with
Decrease litter and graffiti in towns and countryside	-	0	increased use. Access furniture which is vandalised repeatedly may have to be removed. Education and maintenance programmes will have to be in place to address.

Proposed	Action 1B	Alternative to 1B	Action 1C	
Aim 1: continued	Remove barriers	Retain barriers	Improve seating,	
Dundee's greenspaces, waterways and built environment will create attractive corridors and recreational spaces for all to enjoy	and improve chicanes and entrances.	and chicanes at entrances.	signage, paths and lighting.	
SEA Topic and criteria	Impacts			Reasoning
Biodiversity, Flora &	m.pacie			110000
Fauna				
Avoid harm to protected species	0	0	0	Signage, events and community involvement and consultation will improve understanding.
Conserve and enhance natural / semi-natural habitats	0	0	0	The reduced intervention alternative would reduce the accessibility of green spaces and reduce the potential contact and appreciation possible.
Avoid damage to wildlife and geological sites designated for their conservation interest	0	0	0	
Provide opportunities for people to come into contact with and appreciate wildlife and wild places.	++	-	++	
Human Health				
Provide opportunities for healthy outdoor activities	++	-	++	Maintaining current routes and keeping green spaces attractive keep them appealing to use for healthy activity.
Material Assets				
Maintain paths and green space	0	0	++	The material asset includes the path and associated furniture. In some
Improve path provision	++	-	++	locations and for short periods of time, barriers may be required as part of the asset and not be a burden on it.
Cultural Heritage				
Protect historic buildings, archaeological sites and other culturally important features in both urban and rural settings	-/+	+	0	Retaining barriers to access may deter some users, they will also deter legitimate users who encourage appropriate use. Signage will improve understanding.
Support the positive management of cultural heritage resources	0	-/+	+	
Landscape				
Protect and enhance the landscape and townscape, particularly in designated areas	+	-	+	Retaining barriers may keep anti social activity such as motorcycle use and possibly litter and graffiti at a low level. However not increasing the path
Improve satisfaction of people with their neighbourhoods as places to live	-/+	-/+	-/+	However not increasing the path network and reducing access by mobility scooters may reduce local satisfaction. The landscape will not benefit from well design paths and will
Decrease litter and graffiti in towns and countryside	0	++	-/+	suffer from retention of ugly barriers and chicanes
-				

Proposed	Action 1D	Action 1E		
Aim 1:	Audit and	Enhance the		
	maintain the	natural quality and		
Dundee's greenspaces,	Green Circular	character of		
waterways and built	and other existing	Dundee green		
environment will create		_		
attractive corridors and	paths.	space.		
recreational spaces for all				
to enjoy				
SEA Topic and criteria	Impacts			Reasoning
Biodiversity, Flora &				
Fauna				
Avoid harm to protected	0/+	+		Maintaining current routes will not have
species				any negative effect on green areas,
				although may be beneficial by
Conserve and enhance	0	++		encouraging people to stay clear of
natural / semi-natural				sensitive sites.
habitats				Conservation projects with contractors
				or volunteers will be planned to
Avoid damage to wildlife	0	++		enhance biodiversity, and provide
and geological sites				opportunities for public engagement.
designated for their				
conservation interest				
Provide opportunities for	0	++		
people to come into				
contact with and				
appreciate wildlife and				
wild places.				
Human Health				
Provide opportunities for	+	+		Maintaining current routes and keeping
healthy outdoor activities				green spaces attractive keep them
				appealing to use for healthy activity.
				Regular practical conservation tasks
				help keep activity levels up.
Material Assets				
Maintain paths and green	++	+		Audited and maintained paths and
space				enhanced green spaces retain their
Improve path provision	++	+		value as assets.
Cultural Heritage				
Protect historic buildings,	0/+	+		Maintaining current routes will not have
archaeological sites and				any negative effect on green areas,
other culturally important				although may be beneficial by
features in both urban				encouraging people to stay clear of
and rural settings				sensitive sites.
Support the positive	0	+		Enhancement of green spaces needs
management of cultural	_			to reflect the cultural heritage.
heritage resources				Volunteer opportunities may be
				available.
Landscape				
Protect and enhance the	+	++		Maintaining current routes will retain
landscape and				landscape value. Paths are often seen
townscape, particularly in				as part of designed landscapes.
designated areas				Maintained and enhanced paths and
Improve satisfaction of	++	++		green spaces are more appealing to
people with their				use. While litter can be harder to collect
neighbourhoods as				in more natural vegetation, such as
places to live				scrub and hedgerow, these green
Decrease litter and graffiti	++	+		spaces are often more resistant to
in towns and countryside	' '	'		damage than formal green spaces
to this and country side				such as wear on lawns or vandalism in
				formal beds.
L	1	1	I	

Proposed	Action 2A	Alternative 2A	Action 2B	
Aim 2: Dundee's citizens will be	Link paths to neighbouring	Manage access routes within	Promotion of Scottish Outdoor	
aware of their access rights and their responsibilities under the Scottish Outdoor Access Code and use them	authorities and prepare policy for cross-boundary issues.	Dundee boundary, without cross boundary liaison	Access Code Use media such as website, leaflets, events and others. Liaise with private land owners and	
appropriately			user groups	
SEA Topic and criteria Biodiversity, Flora &	Impacts	_	1	Reasoning
Fauna				
Avoid harm to protected species	-/+	0	+	Well planned paths which cross boundaries will need to be assessed for biodiversity impact both sides of the
Conserve and enhance natural / semi-natural habitats	-/+	0	+	boundary, but these paths are important to encourage people to explore and appreciate their wider surroundings.
Avoid damage to wildlife and geological sites designated for their conservation interest	-/+	0	+	The promotion of SOAC and landowner and user group liaison will reduce the impact of access to sensitive sites.
Provide opportunities for people to come into contact with and appreciate wildlife and wild places.	+	-	+	
Human Health				
Provide opportunities for healthy outdoor activities	+	-	+	Cross boundary access extends opportunities for healthy activity. Engagement through SOAC also encourages physical activity.
Material Assets				
Maintain paths and green space	+	0	+	Responsible access can reduce wear to trails. Liaison with landowners and
Improve path provision	+	0	+	neighbouring authority can increase the connected path network. Increased cross boundary liaison can increase opportunities for external funding.
Cultural Heritage				
Protect historic buildings, archaeological sites and other culturally important features in both urban and rural settings	-/+	0	+	Well planned paths which cross boundaries will need to be assessed for cultural heritage impact both sides of the boundary, but these paths are important encourage people to explore
Support the positive management of cultural heritage resources	0	0	0	and appreciate their wider surroundings. Promotion of SOAC encourages respect for cultural heritage sites.
Landscape				ŭ
Protect and enhance the landscape and townscape, particularly in designated areas	+	0	+	Landscapes cross boundaries and liaison will help retain consistency. SOAC encourages respect and promotion and enforcement will benefit
Improve satisfaction of people with their neighbourhoods as places to live	0	-	+	promotion and enforcement will benefit the treatment of neighbourhoods including litter and graffiti which may increase with increase use of paths crossing boundaries for example.
Decrease litter and graffiti in towns and countryside	-	+	++	

Aim 3:	Proposed	Action 3A	Action 3B	Action 3C	
Dundee City Council will uphold its statutory requirements of the Land Reform (Scotland) Act 2003 by delivering its duties and using related powers SEA Topic and criteria Biodiversity, Flora & Fauna Avoid harm to protected species and users. Provide apportunities for people to their conservation interest of the Hand and guidance. The conservation interest or provide a periodic and wild places. Will have been been been been some form with the Local Access Forum (guidance for mis some one places providing appreciation and understanding). Avoid damage to wildlife and been some into contact with and appreciate wildlife, and the Local authorities for healthy outdoor activities Provide opportunities for healthy outdoor activities Maintain paths and green space. Material Assets Maintain paths and green space. Material Assets Maintain paths and green space. Material Heritage Maintain paths and green space. Maintain paths and green space					
uphold its statutory requirements of the Land Reform (Scotland) Act 2003 by delivering its duties and using related powers SEA Topic and criteria Biodiversity, Flora & Fauna Avoid harm to protected + 0 0 0 Keeping Core Paths open will encourage people to stick to the path habitats Avoid damage to wildlife and elegiological sites designated for their and appreciate wildlife and wild places. Human Health Provide opportunities for healthy outdoor activities Maintain paths and green space. Material Assets Maintain paths and green space. Material Assets Maintain paths and green space. Improve path provision the calculated wild appreciate wild appreciate wildlife and wild places. Protect historic buildings, archaeological sites and other culturally important features in both urban and rural settings Archaeological sites and other culturally important features in both urban and rural settings Support the positive management of cultural heritage resources Lumade rural and enhanced. Landscape	-				
requirements of the Land Reform (Scotland) Act 2003 by delivering its duties and using related powers SEA Topic and criteria Biodiversity, Flora & Fauna Avoid harm to protected species Avoid harm to protected species Avoid damage to wildlife and the habitats Avoid damage to wildlife and elevation interest Avoid damage to wildlife and elevation interest Avoid conservation interest Avoid conservation interest Provide opportunities for people to end wild places. Human Health Provide opportunities for healthy outdoor activities Maintain paths and green space. Provice photocome and provided and prov				(and sub groups)	
Reform (Scotland) Act 2003 by delivering its duties and using related powers and users. Biodiversity, Flora & Fauna Fauna			issues complaints		
2003 by delivering its duties and using related powers SEA Topic and criteria Biodiversity, Flora & Fauna Avoid harm to protected species Conserve and enhance + + + + + + + + + + + + + + + + + + +			and support land		
duties and using related powers SEA Topic and criteria Biodiversity, Flora & Fauna Avoid harm to protected species Conserve and enhance hatural / semi-natural habitats Avoid damage to wildlife and species Avoid damage to wildlife habitats Avoid mage to wildlife habitats Avoid mage to wildlife habitats Biolike Watching guidance. The Core Paths allow access to gree places providing opportunities to engage with wildlife, and the Local Access Forum is looking at Heritage trails to encourage appreciation and understanding. Wildlife watching guidance. The Core Paths allow access to gree places providing opportunities to engage with wildlife, and the Local Access Forum is looking at Heritage trails to encourage appreciation and understanding. Wildlife variances and understanding and understanding and understanding. Wildlife variances and understanding and underst			owners, managers		
Dowers SEA Topic and criteria Impacts Reasoning			and users.		
SEA Topic and criteria Impacts Reasoning Biodiversity, Flora & Fauna Avoid harm to protected +					
Biodiversity, Flora & Fauna	powere				
Avoid harm to protected species		Impacts			Reasoning
Avoid harm to protected species Avoid harm to protected species Conserve and enhance natural / semi-natural habitats Avoid damage to wildlife and guidance for the sites of the path protecting delicate habitats close-by An Access Forum (DLAF) will help the local authority deal with access whice is disturbing wildlife, including provide designated for their conservation interest Provide opportunities for people to come into contact with and appreciate wildlife and wild places. Human Health Provide opportunities for healthy outdoor activities Maintain paths and green space Maintain paths and green space Maintain paths and green space Improve path provision ++ ++ ++ ++ ++ ++ ++ ++ ++ ++ ++ ++ ++					
species Conserve and enhance natural / semi-natural habitats An Access Officer and Dundee Loca Access Forum (DLAF) will help the habitats Avoid damage to wildlife and side wildlife and geological sites designated for their onservation interest Provide opportunities for people to come into contact with and appreciate wildlife and wild papreciate wildlife and wild places. Human Health Provide opportunities for healthy outdoor activities Maintain paths and green space Material Assets Maintain paths and green space Improve path provision Attendance wild provision Cultural Heritage Protect historic buildings, and her her the positive management of cultural heritage resources Landscape ### ### ### ### ### ### ### ### ### #		+	0	0	Keeping Core Paths open will
natural / semi-natural habitats Access Forum (DLAF) will help the local authority deal with access whice is disturbing wildlife, including provide and geological sites designated for their conservation interest Provide opportunities for people to come into contact with and appreciate wildlife and wild places. Human Health Provide opportunities for healthy outdoor activities **The Core Paths allow access to gree places providing opportunities to engage with wildlife, and the Local Access Forum is looking at Heritage trails to encourage appreciation and understanding. **Human Health** Provide opportunities for healthy outdoor activities **Human Health** Provide opportunities for healthy outdoor activities **Human Health** **Heritage The Core Paths provide a network of active travel routes, which the Local Access Forum help guide and prome With increased use of open space, there is increased likelihood of conflict between users. Mitigation may include policing and amending local Management Rules to ensure responsible access. **Material Assets** Material Assets Maintain paths and green space here here is increased likelihood of conflict between users. Mitigation may include policing and amending local Management Plates to ensure responsible access. **Material Assets** Material Assets **Material Assets** Material Assets **Material Assets** **Material Assets* **Materia					encourage people to stick to the paths, protecting delicate habitats close-by.
habitats Avoid damage to wildlife and geological sites designated for their conservation interest Provide opportunities for people to come into contact with and appreciate wildlife and appreciate wildles and appreciate wildles and appreciate wildles and appreciate wildles are the total vibrant and appreciate wildles and wild places. Human Health Provide opportunities for healthy outdoor activities ### O ### The Core Paths provide a network of active travel routes, which the Local Access Forum help guide and prome with increased use of open space, there is increased likelihood of conflibetween users. Mitigation may inclue policing and amending local Management Rules to ensure responsible access. Material Assets Maintain paths and green space	Conserve and enhance	+	+	+	An Access Officer and Dundee Local
Avoid damage to wildlife and geological sites designated for their conservation interest Provide opportunities for people to come into contact with and appreciate wildlife and wild places. Provide opportunities for healthy outdoor activities or healthy outdoor activities active travel routes, which the Local Access Forum religious of the color of healthy outdoor activities or healthy outdoor	natural / semi-natural				
Avoid damage to wildlife and goological sites designated for their conservation interest Provide opportunities for people to come into contact with and appreciate wildlife and wild places. Human Health Provide opportunities for healthy outdoor activities Healthy outdoor activities Material Assets Maintain paths and green space Improve path provision Health provision Maintain paths and green space Improve path provision Health provision Healthy outdoor activities Maintain paths and green space Improve path provision Coultural Heritage Protect historic buildings, archaeological sites and other culturally important features in both urban and rural settings Support the positive management of cultural heritage resources Landscape Here is increased inclusion and understanding. Here is increased inclusion and understanding. Here is increased inclusion and understanding. Heritage is correctly access forum is looking at Heritage in engage with wildlife, and the Local Access Forum is looking at Heritage in the Local Access Forum is looking at Heritage in the Local Access Forum is looking at Heritage in the Local Access Forum help guide an entwork of active travel routes, which the Local Access Forum help guide and prome With increased use of open space, there is increased likelihood of conflict the sincreased likelihood of confliction and prome with increased use of open space, there is increased likelihood of confliction and prome with increased likelihood of confliction and increased likelihood of confliction and prome with increased likelihood of confliction and prome with increased likelihood of confliction and prome with increased likelihood of confliction and increased likelihood of confliction and increased likelihood of confliction an	habitats				local authority deal with access which
and geological sites designated for their conservation interest Provide opportunities for people to come into contact with and appreciate wildlife and wild places. Human Health Provide opportunities for healthy outdoor activities ### Access Forum is looking at Heritage ### The Core Paths provide a network o active travel routes, which the Local Access Forum help guide and prome With increased use of open space, there is increased likelihood of conflib between users. Mitigation may inclue policing and amending local Management Rules to ensure responsible access. #### The Access Officer and DLAF will ensure that the Core Path assets are features in both urban and rural settings Support the positive management of cultural heritage resources #### ### #### ######################					
designated for their conservation interest places providing opportunities to places providing opportunities for people to come into contact with and appreciate wildlife and wild places. Human Health Provide opportunities for healthy outdoor activities Human Health Provide opportunities for healthy outdoor activities Material Assets Maintain paths and green space Improve path provision ++ ++ ++ ++ ++ ++ ++ ++ ++ ++ ++ ++ ++		+	+	+	
conservation interest Provide opportunities for people to come into contact with and appreciate wildlife and wild places. Human Health Provide opportunities for healthy outdoor activities Human Health Provide opportunities for healthy outdoor activities for healthy outdoor activities Human Health Provide opportunities for healthy outdoor activities Human Health Provide opportunities for healthy outdoor activities Human Health Provide opportunities for healthy outdoor activities and punction may include an elever to active travel routes, which the Local Access Forum help guide and promise for healthy outdoor activities increased likelihood of conflict here is increased likelihood of confliction may include policing and amending local Management fluides to ensure responsible access. Hartial Assets Maintain paths and green space. Hartial Assets Ha					
Provide opportunities for people to come into contact with and appreciate wildlife and wild places. Human Health Provide opportunities for healthy outdoor activities Provide opportunities for healthy outdoor activities Provide opportunities for healthy outdoor activities With increased use of open space, there is increased likelihood of conflibetween users. Mitigation may include policing and amending local Management Rules to ensure responsible access. Material Assets Maintain paths and green space space with the Core Path space space space space with the Core Path space sp					
people to come into contact with and appreciate wildlife and wild places. Human Health Provide opportunities for healthy outdoor activities Healthy outdoor activities Here is increased likelihood of conflicting and amending local Management Rules to ensure responsible access. Material Assets Material Assets Maintain pack Improve path provision Protect historic buildings, archaeological sites and other culturally important features in both urban and rural settings Support the positive management of cultural heritage resources Landscape Landscape Access Forum is looking at Heritage trails to encourage appreciation and understanding. Access Forum is looking at Heritage trails to encourage appreciation and understanding. Heritage trails to encourage anetwork of active travel routes, which the Local Access Forum help guide and entework of active travel routes, which the Local Access of open setting trails entework of active travel routes, which the Local Access of open setting trails entework of active travel routes, which the Local Access of open setting trails entework of active trails entework of active travel routes, which the Local Access of open se					
contact with and appreciate wildlife and wild places. Human Health Provide opportunities for healthy outdoor activities Human Health Provide opportunities for healthy outdoor activities Healthy outdoor activities Healthy outdoor activities The Core Paths provide a network of active travel routes, which the Local Access Forum help guide and prome With increased use of open space, there is increased likelihood of conflict between users. Mitigation may include policing and amending local Management Rules to ensure responsible access. Material Assets Maintain paths and green space with the confliction of the policing and amending local Management Rules to ensure responsible access. Material Assets Maintain paths and green with the core Path assets are retained and enhanced. Cultural Heritage Protect historic buildings, archaeological sites and other culturally important features in both urban and rural settings Support the positive management of cultural heritage resources Support the positive management of cultural heritage resources Landscape Healthy Outdoor activities ++ The Core Paths provide a network of active travel routes, which the Local Access Officer and DLAF will support the management of access outes we have a neutral affect on local cultural sites. The Access Officer and DLAF will support the management of access away from delicate sites and to devergo projects to interpret and enhance cultural features. Landscape		++	+	++	
appreciate wildlife and wild places. Human Health Provide opportunities for healthy outdoor activities Human Health Provide opportunities for healthy outdoor activities Human Health Provide opportunities for healthy outdoor activities Human Health Provide opportunities for healthy outdoor activities Human Health Provide opportunities for healthy outdoor activities Human Health Human Health Froude opportunities for healthy outdoor activities Human Health Human Health Froude opportunities for healthy outdoor activities Human Health Human Health Human Health Human Health Human Health Froide opportunities for healthy outdoor activities, which the Local Access Forum help guide and prome With increased use of open space, there is increased likelihood of conflict between users. Mitigation may include policing and amending local Management fules to ensure responsible access. Material Assets Maintain paths and green Human Health Human H					
wild places. Human Health Provide opportunities for healthy outdoor activities ### Provide opportunities for healthy outdoor activities #### Provide opportunities for healthy outdoor activities ##### Provide opportunities for healthy outdoor activities ###################################					
Human Health Provide opportunities for healthy outdoor activities ++					understanding.
Provide opportunities for healthy outdoor activities ### The Core Paths provide a network of active travel routes, which the Local Access Forum help guide and prome With increased use of open space, there is increased likelihood of conflip between users. Mitigation may include policing and amending local Management Rules to ensure responsible access. #### The Access Officer and DLAF will ensure that the Core Path assets are retained and enhanced. #### Cultural Heritage Protect historic buildings, archaeological sites and other culturally important features in both urban and rural settings #### Support the positive management of cultural heritage resources ##### #### #########################					
healthy outdoor activities Cultural Heritage		++	0	+	The Core Paths provide a network of
Access Forum help guide and promo With increased use of open space, there is increased likelihood of conflict between users. Mitigation may include policing and amending local Management Rules to ensure responsible access. Material Assets Maintain paths and green ++ ++ ++ ++ The Access Officer and DLAF will ensure that the Core Path assets are limprove path provision ++ ++ ++ retained and enhanced. Cultural Heritage Protect historic buildings, archaeological sites and other culturally important features in both urban and rural settings Support the positive management of access Support the positive management of cultural heritage resources Landscape		• •			
With increased use of open space, there is increased likelihood of confli between users. Mitigation may include policing and amending local Management Rules to ensure responsible access. Maintain paths and green space					
between users. Mitigation may include policing and amending local Management Rules to ensure responsible access. Material Assets					
Policing and amending local Management Rules to ensure responsible access. Material Assets					there is increased likelihood of conflict
Material Assets Maintain paths and green space					between users. Mitigation may include
Material Assets Maintain paths and green space					
Material AssetsMaintain paths and green space++++++The Access Officer and DLAF will ensure that the Core Path assets are retained and enhanced.Improve path provision++++++retained and enhanced.Cultural HeritageMaintaining current access routes with have a neutral affect on local cultural sites.Protect historic buildings, archaeological sites and other culturally important features in both urban and rural settings+Maintaining current access routes with have a neutral affect on local cultural sites.Support the positive management of cultural heritage resources0++ <td></td> <td></td> <td></td> <td></td> <td></td>					
Maintain paths and green space	Motorial Assets				responsible access.
space ensure that the Core Path assets are retained and enhanced. Cultural Heritage Protect historic buildings, archaeological sites and other culturally important features in both urban and rural settings Support the positive management of cultural heritage resources Landscape ensure that the Core Path assets are retained and enhanced. Heritage ensure that the Core Path assets are retained and enhanced. Heritage ensure that the Core Path assets are retained and enhanced. Heritage ensure that the Core Path assets are retained and enhanced. Heritage ensure that the Core Path assets are retained and enhanced. Heritage ensure that the Core Path assets are retained and enhanced. Heritage ensure that the Core Path assets are retained and enhanced. Heritage ensure that the Core Path assets are retained and enhanced. Heritage ensure that the Core Path assets are retained and enhanced. Heritage ensure that the Core Path assets are retained and enhanced. Heritage ensure that the Core Path assets are retained and enhanced. Heritage ensure that the Core Path assets are retained and enhanced. Heritage ensure that the Core Path assets are retained and enhanced. Heritage ensure that the Core Path assets are retained and enhanced. Heritage ensure that the Core Path ensure that the color of the		1.1	1 1	1.1	The Access Officer and DLAE will
Cultural Heritage Protect historic buildings, archaeological sites and other culturally important features in both urban and rural settings Support the positive management of cultural heritage resources Landscape Haintaining current access routes we have a neutral affect on local cultural sites. The Access Officer and DLAF will support the management of access away from delicate sites and to development and enhance cultural features.	space	TT	***	TT	ensure that the Core Path assets are
Protect historic buildings, archaeological sites and other culturally important features in both urban and rural settings Support the positive management of cultural heritage resources H		++	++	++	
archaeological sites and other culturally important features in both urban and rural settings Support the positive management of cultural heritage resources have a neutral affect on local cultural sites. The Access Officer and DLAF will support the management of access away from delicate sites and to development and enhance cultural features. Landscape					
other culturally important features in both urban and rural settings Support the positive management of cultural heritage resources sites. The Access Officer and DLAF will support the management of access away from delicate sites and to dever projects to interpret and enhance cultural features. Landscape		0	+	+	
features in both urban and rural settings Support the positive management of cultural heritage resources The Access Officer and DLAF will support the management of access away from delicate sites and to developed the projects to interpret and enhance cultural features. Landscape					The Access Officer and DLAF will
and rural settings Support the positive o + + + away from delicate sites and to dever management of cultural heritage resources Landscape support the management of access away from delicate sites and to dever projects to interpret and enhance cultural features.					
Support the positive management of cultural heritage resources + + + away from delicate sites and to develop projects to interpret and enhance cultural features. Landscape					
management of cultural heritage resources projects to interpret and enhance cultural features. Landscape					
heritage resources cultural features. Landscape		U	+	†	projects to interpret and enhance
Landscape					
					Cantarar routaros.
production of the production of the production of the parties and production of the parties are parties are production of the parties are production of the		+	+	+	The retention of core paths will retain
					the value of paths and associated
					features in the landscape. Open Core
					Paths continue to allow people to enjoy and appreciate their local surroundings,
Improve satisfaction of ++ + + and appreciate their local surrounding		++	+	+	
people with their although graffiti and litter may increa					although graffiti and litter may increase
neighbourhoods as with increased use.					with increased use.
places to live The Access Officer and DLAF work to	places to live				The Access Officer and DLAF work to
Decrease litter and graffiti o + + enhance landscape. DLAF allows		0	+	+	
	in towns and countryside				people to become involved in decision
making to help improve their local					
neighbourhood.					neighbourhood.

Proposed	Action 4A	Action 4B	Alternative to 4B	
Aim 4:	Access to the	New retail,	New retail and	
Dundee's citizens will be	outdoors is	housing and road	housing	
more active in their travel	promoted as the best way to	developments are required to include	developments only along the	
and recreation, with	increase physical	cycling and	Green Circular	
improved physical fitness	activity and to	walking provision	need to plan link	
and mental well-being	improve physical	prior to Planning	routes prior to	
	and mental health.	Permission.	Planning	
SEA Topic and criteria	Impacts		Approval.	Reasoning
Biodiversity, Flora &	Impacts			Tieasoning
Fauna	-	1-	1-	There is the geteralist for your getter
Avoid harm to protected species	0	-/0	-/o	There is the potential for new paths and increased visitor pressure to disturb habitats and protected species,
Conserve and enhance	0	-/o	-/o	but also for people to enjoy the
natural / semi-natural habitats				outdoors and our local biodiversity. The impact of paths and access should be
Habitats				considered at the initiation of a project
Avoid damage to wildlife	0	-/o	-/0	such as with Planning Application for a
and geological sites				new development and mitigation
designated for their				included at that time. Paths will impact
conservation interest				considerably less than the developments they serve in Dundee's
Provide opportunities for people to come into	+	++	+	mainly urban situation.
contact with and				Restricting link routes only to
appreciate wildlife and				developments near the Green Circular
wild places.				will limit opportunities for green space
Human Health				appreciation.
Provide opportunities for	++	++	+	New paths from new houses and
healthy outdoor activities				promotion of access will increase the
				use of the outdoors for active travel etc.
				Restricting link routes only to
				developments near the Green Circular will limit opportunities for healthy
				activity.
Material Assets				
Maintain paths and green space	-	+	+	Increased use and a larger network will increase wear and stretch revenue
Improve path provision	0	++	+	budgets, unless new solutions used
				(Action 5E). Alternative 4B reduces
				maintenance burden, also limits the
Cultural Heritage				benefit to the asset.
Protect historic buildings,	-	0	0	There is the potential for increased
archaeological sites and				outdoor activity to damage sensitive
other culturally important				cultural sites, but also these to be better managed due to the increased access. In a recent project for example,
features in both urban and rural settings				
Support the positive	+	0	0	Myrekirk Stone Circle has had to be
management of cultural		-		protected but public awareness has
heritage resources				been raised.
Landscape				NATI II
Protect and enhance the	-	+	-	While new paths and promoted access may increase activities which lead to
landscape and townscape, particularly in				litter etc, paths should help new
designated areas				housing fit into the landscape and help
Improve satisfaction of	+	++	-	people enjoy their local surroundings.
people with their				Alternative 4B means that some new
neighbourhoods as				housing and their communities will be
places to live Decrease litter and graffiti	-	_	_	left without well thought out walking and cycling links to their surrounding
in towns and countryside		_		areas, or well designed paths in their
to this did oodility side				landscapes.

Proposed	Action 4C	Action 4D	Action 4E	
Aim 4:	Promoted and	Volunteers and	Travel Planning.	
Dundee's citizens will be	safe walking,	Sustrans work	Maintain	
more active in their travel	cycling and horse	with landowners	dundeetravelinfo	
and recreation, with	riding routes link	and City Council	.com. Recognition	
improved physical fitness	green spaces,	to maintain and	of value of Active	
and mental well-being	schools and	improve path	Travel will feature	
and montal non-somig	places of work	network.	in Dundee Local	
	with residential		Plan.	
SEA Topic and criteria	areas. Impacts			Reasoning
Biodiversity, Flora &	Impuoto			ricusorining
Fauna				
Avoid harm to protected	0	0	0	There is the potential for increased
species				visitor pressure to disturb habitats and protected species, but also for people
Conserve and enhance	0	0	0	to enjoy the outdoors and our local
natural / semi-natural				biodiversity. The impact of promoted
habitats				access should be considered at the
				initiation of a project and mitigation
Avoid damage to wildlife	0	0	0	included at that time.
and geological sites				
designated for their conservation interest				
Provide opportunities for	+	++	0	
people to come into		TT	0	
contact with and				
appreciate wildlife and				
wild places.				
Human Health				
Provide opportunities for	++	++	++	Providing opportunities for regular
healthy outdoor activities				active volunteering or active travel
Material Access				increases physical activity.
Material Assets Maintain paths and green	-	++	_	Encouraging more active travel will add
space		T T T		wear and maintenance burden to the
Improve path provision	+	+	0	path budgets, however path volunteers
				can help improve the paths very
				economically.
Cultural Heritage	_		-	The unit of the control of the contr
Protect historic buildings,	0	+	0	There is the potential for increased
archaeological sites and				outdoor activity to damage sensitive
other culturally important features in both urban				cultural sites, but also these to be better managed due to the increased access. Volunteers may be able assist the protection and promotion of cultural
and rural settings				
Support the positive	0	+	0	
management of cultural				heritage.
heritage resources				
Landscape				
Protect and enhance the	-	+	0	Volunteers can significantly improve
landscape and				local areas, combat graffiti and litter and increase perceptions of
townscape, particularly in				
designated areas				neighbourhoods. Information about
Improve satisfaction of	+	++	+	travel routes can increase knowledge
people with their				of local areas, improving satisfaction.
neighbourhoods as places to live				
Decrease litter and graffiti	_	++	0	1
in towns and countryside		77		
towns and countryside				

Proposed	Action 4F	Action 4G	
Aim 4:	Park and Stride.	Support volunteer	
Allii 4.			
Dundee's citizens will be	Investigate	projects including	
more active in their travel	locations of Park	health walks	
and recreation, with	and Cycle	leaders, path	
improved physical fitness	Schemes at the	volunteers, local	
and mental well-being	West and East of	access forum.	
and mental well-being	Dundee.		
OFA Total and a discount			Bernette
SEA Topic and criteria Biodiversity, Flora &	Impacts		Reasoning
Fauna			
Avoid harm to protected	-/+	0	A new parking area for cyclists could
species			have landscape impact which will have to be assessed and mediated. An
Conserve and enhance	-/+	+	existing car park should be used.
natural / semi-natural			Involving volunteers in our open
habitats			spaces increases engagement with
- Tabitato			these spaces
Avoid damage to wildlife	-/+	+	While the increase use of open spaces
and geological sites	/ T	Т	may disturb wildlife, supporting this
designated for their			increase with organised groups and
			promoted routes away from delicate
Conservation interest			areas will help control impact.
Provide opportunities for	0	++	Encouraging and guiding volunteering
people to come into			
contact with and			will provide opportunities for people to
appreciate wildlife and			carry out practical improvements to
wild places.			habitats, and increase appreciation of
Human Health			wild spaces.
			These projects increase why size!
Provide opportunities for	++	++	These projects increase physical
healthy outdoor activities			activity.
Material Assets			Milette control and a second and a second and a
Maintain paths and green	-	++	While volunteers can help maintain
space			paths and green spaces, increase use
Improve path provision	+	+	will increase wear and maintenance.
Cultural Heritage			
Protect historic buildings,	0	+	The location of any new park and cycle
archaeological sites and			location would have to be assessed to
other culturally important			prevent damage.
features in both urban			Volunteers may be able assist the
and rural settings			protection and promotion of cultural
Support the positive	0	+	heritage.
management of cultural			Increased use in led groups is unlikely
heritage resources			to increase wear, and promoted routes
1			etc will guide people to be responsible.
Landscape			
Protect and enhance the	+/-	+	A new parking area for cyclists could
landscape and			have landscape impact which will have
townscape, particularly in			to be assessed and mediated. An
designated areas			existing car park should be used.
Improve satisfaction of	+/-	++	Volunteer projects have the capacity to
people with their	.,		improve our green spaces, and to
neighbourhoods as			improve local people's satisfaction with
places to live			their neighbourhoods.
			thon heighbouthoods.
Decrease litter and graffiti	-	++	Increased guided activity will reduce
in towns and countryside			Increased guided activity will reduce
			anti social behaviour, and promotional
			material will encourage responsible
			 access.

Proposed	Action 4H	Alternative to 4H	Action 4I	
Aim 4:	Support Health	Deliver Health	Capitalise on	
	Walks groups,	Walks only	opportunities for	
Dundee's citizens will be	routes and	through staff walk	promotion such as	
more active in their travel	volunteers.	leaders and	infrastructure	
and recreation, with	Link to social and	promoted through	improvement and	
improved physical fitness	green	the internet	Cyclathon, cycle	
and mental well-being	prescriptions and	the internet	tours and bike	
	health		week, and cycle	
	professional		training schemes.	
	referrals.		training schemes.	
SEA Topic and criteria	Impacts			Reasoning
Biodiversity, Flora &	impacts			neasoning
Fauna				
Avoid harm to protected	0	0	-	Health walks delivered only through
species				staff leaders will limit the number
•				walking groups and will be more liable
Conserve and enhance	0	0	0	to be short lived during funding cuts.
natural / semi-natural				
habitats				
Hasilato				
Avoid damage to wildlife	0	0	0	
and geological sites				
designated for their				
conservation interest				
Provide opportunities for	++	+	+	
people to come into	' '	·	'	
contact with and				
appreciate wildlife and				
wild places.				
Human Health				
Provide opportunities for	++	+	++	These projects get people out and
healthy outdoor activities				about and more physically active.
Material Assets				1 ,
Maintain paths and green	-	0	-	Promoting routes increases visitors and
space				increases wear.
Improve path provision	0	0	0	
Cultural Heritage				
Protect historic buildings,	0	0	0	It is unlikely that led health walks will
archaeological sites and				impact on historical sites, although they
other culturally important				may raise awareness, although relying on paid staff will reduce the capacity of possible positive outputs.
features in both urban				
and rural settings				
Support the positive	0	0	0	<u> </u>
management of cultural				
heritage resources				
Landscape				
Protect and enhance the	0	0	0	Alternative 4H does not maximize the
landscape and				capacity of health walks by not utilising
townscape, particularly in				volunteers or health practitioners
designated areas				
	++	-	0	
Improve satisfaction of		İ	1	
people with their				
people with their neighbourhoods as				
people with their neighbourhoods as places to live				
people with their neighbourhoods as places to live Decrease litter and graffiti	+	+	0	
people with their neighbourhoods as places to live	+	+	0	

Proposed	Action 4J	Action 4K	
Aim 4:	Investigate	Maintain and	
	projects to be	reprint Dundee	
Dundee's citizens will be	developed as	Cycle Map. New	
more active in their travel	Heritage Trails	opportunities for	
and recreation, with	such as Dighty	promotion need to	
improved physical fitness	Trail and Tay	be capitalised on	
and mental well-being	Trail.	to renew public	
	I I all.	interest.	
		mieresi.	
SEA Topic and criteria	Impacts		Reasoning
Biodiversity, Flora &			
Fauna			
Avoid harm to protected	+/-	0	Trails and maps aim to increase the
species			use of our accessible open spaces,
·			and could lead to disturbance and
Conserve and enhance	+/-	0	habitat damage. Trails will need to be
natural / semi-natural			designed with delicate areas in mind
habitats			and information given to help visitors
			enjoy biodiversity without disturbing it.
Avoid damage to wildlife	+/-	0	Example Tay wildlife watch code
and geological sites			=xample ray maile materiosas
designated for their			
conservation interest			
Provide opportunities for			
	+	+	
people to come into			
contact with and			
appreciate wildlife and			
wild places.			
Human Health			T
Provide opportunities for	+	++	These alternatives limit the benefits of
healthy outdoor activities			paths and walking groups.
Material Assets			
Maintain paths and green	-	-	Increased promotion, increases use
space			and wear on the asset.
Improve path provision	0	0	
Cultural Heritage			
Protect historic buildings,	0	0	The promoted routes are designed to
archaeological sites and			avoid damage to sensitive sites, and
other culturally important			are on current, well made wide paths or
features in both urban			roads.
and rural settings			
Support the positive	+	0	Heritage trails encourage appreciation
management of cultural			of our heritage and may lead to greater
heritage resources			management.
			·
Landscape			
Protect and enhance the	+	0	The promotion of routes may increase
landscape and			visitor pressure and littering. Guidance
townscape, particularly in			needs to be provided on the leaflets
designated areas			etc. These trails encourage visits by
Improve satisfaction of	++	+	local people and encourages there
people with their			understanding and appreciation of their
neighbourhoods as			local environment.
places to live			
	-	-	
Decrease litter and graffiti in towns and countryside	-	-	

Proposed	Action 5A	Action 5B	Action 5C	
Aim 5:	Remove barriers	Improve seating,	Liaise with	
Donada a saill le assa sa atha	to access. Safe	signage, surfaces,	Community Safety	
Dundee will have paths,	crossing points	cycle trails, horse	Wardens, police	
cycleways and public	are required for	trails and lighting	and park and	
spaces of the highest	busy roads. Fund	etc to make	leisure staff to	
quality, which are	alternative Green	access simple and	control problems	
accessible, safer, well				
maintained and fully used	Circular / NCN at	appealing.	of illegal motor	
by all	Docks, to allow		vehicles/craft in	
· •	young people and		open spaces and	
	walkers access.		Tay estuary.	
SEA Topic and criteria	Impacts			Reasoning
Biodiversity, Flora &				
Fauna				
Avoid harm to protected	-	-	+	Removing barriers may allow more
species				illegal motor vehicle use which could
				damage and disturb habitats and
Conserve and enhance	-	-	+	wildlife. This will have to be considered
natural / semi-natural				before barriers are removed to
habitats				encourage wheelchair, pushchair,
. asitate				tandem etc users.
Avoid damage to wildlife	-	_	+	
and geological sites			'	Providing more facilities will encourage
designated for their				visitors to stay longer and return more
conservation interest				frequently, adding to disturbance, but
Provide opportunities for	+	+	+	also allowing greater appreciation of
people to come into				wildlife.
contact with and				
appreciate wildlife and				Action 5C provides for control of
wild places.				problems caused by 5A and 5B
Human Health				
Provide opportunities for	++	++	0	Removing barriers and including seats
healthy outdoor activities				allow those less able to use open
•				spaces for physical activity.
Material Assets				
Maintain paths and green	-	0	+	Allowing freer access will increase
space				maintenance because of increased
Improve path provision	-	0	0	use. 5C will reduce motorcycle use,
improve patri provision			o o	extending the life of paths.
Cultural Heritage				extending the life of paths.
Protect historic buildings,	0	0	0	It is not considered likely that these
archaeological sites and	U		O .	projects will cause any significant
other culturally important				impact on the local cultural sites
				impact on the local cultural sites
features in both urban				
and rural settings				
Support the positive	0	0	0	
management of cultural				
heritage resources				
Landscape				
Protect and enhance the	0	+/-	0	Altering barriers and providing seats
landscape and				etc leading to increased use, will help
townscape, particularly in				improve local satisfaction.
designated areas				
Improve satisfaction of	+	+	+	New seats and lights etc may be
people with their				targeted for graffiti.
neighbourhoods as				Largottod for gramm.
				Local patrolling and policing will reduce
places to live				graffiti and anti social behaviour.
Decrease litter and graffiti	0		++	grannı anu anıı sociai bellaviour.
in towns and countryside				

Proposed	Action 5D	Action 5E	Alternative to 5E	
Aim 5:	New opportunities	Opportunities for	Utilise traditional	
	for promotion	new solutions in	methods in	
Dundee will have paths,	need to be	outdoor access	access projects	
cycleways and public	capitalised on to	will be provided in	Dundee green	
spaces of the highest	renew public	Dundee green	spaces.	
quality, which are	interest.	spaces wherever	эрассы.	
accessible, safer, well	mitoroot.	possible.		
maintained and fully used		poddibio.		
by all				
SEA Topic and criteria	Impacts			Reasoning
Biodiversity, Flora &	•			
Fauna				
Avoid harm to protected	0	-/+	-/+	Novel solutions such as new materials,
species				technology or designs will have to be
			,	tested on less sensitive areas, but will
Conserve and enhance	0	-/+	-/+	have to demonstrate improved qualities
natural / semi-natural				such as ease of maintenance, reduced
habitats				costs and ease of use for all to be successful.
Avoid damage to wildlife	0	-/+	-/+	New promotional aids or activities
and geological sites	0	-/+	-/+	could increase the number of people
designated for their				accessing the environment and could
conservation interest				increase pressure on sensitive areas,
Provide opportunities for	+	+	+	but also promoting the opportunities for
people to come into	*	T	*	volunteering.
contact with and				Mitigation may be needed. An example
appreciate wildlife and				is the use of solar lights which may
wild places.				increase visits after dark, which may
- 1				need to be screened to reduce impact
				on natural diurnal rhythms.
Human Health				N. I.E. W. I.E.
Provide opportunities for	+	+	0	New solutions will make access to the
healthy outdoor activities				outdoors easier and more attractive to enjoy actively.
Material Assets				enjoy actively.
Maintain paths and green	0	+	-	New path design should add value to
space				the path resource and reduce
Improve path provision	0	+	0	maintenance. A good example is the
h h				use of recycled plastic to replace rotten
				timber steps.
Cultural Heritage				
Protect historic buildings,	0	-/+	-/+	New technology will not impact on
archaeological sites and				cultural sites unless there is a
other culturally important				significant increase in visitors to these
features in both urban				sites, and in this case visitor
and rural settings				management mitigation will be
Support the positive	+	0	0	required, such as protective fencing. Promotional materials will include
management of cultural heritage resources				information on volunteer opportunities.
Landscape				information on volunteer opportunities.
Protect and enhance the	0	-/+	+	New technology does not always fit in
landscape and		' '		to the landscape. Brightly coloured
townscape, particularly in				tarmac and solar lights are only
designated areas				suitable in urban locations for example.
Improve satisfaction of	+	-/+	-/+	New materials may also have
people with their		, .	, .	implications for vandalism and graffiti
neighbourhoods as				removal.
	1			Promotion increases appreciation of
places to live				
places to live Decrease litter and graffiti	0	-/+	-/+	our surroundings.
	0	-/+	-/+	

Appendix C: The Conservation (Natural Habitats, &c.) Regulations 1994

Grant of licences for certain purposes

44.—(1) Regulations 39, 41 and 43 do not apply to anything done for any of the following purposes under and in accordance with the terms of a licence granted by the appropriate authority.

- (2) The purposes referred to in paragraph (1) are-
 - (a) scientific or educational purposes;
 - (b) ringing or marking, or examining any ring or mark on, wild animals;
 - (c) conserving wild animals or wild plants or introducing them to particular areas;
 - (d) protecting any zoological or botanical collection;
 - (e) preserving public health or public safety or other imperative reasons of overriding public interest including those of a social or economic nature and beneficial consequences of primary importance for the environment;
 - (f) preventing the spread of disease; or
 - (g) preventing serious damage to livestock, foodstuffs for livestock, crops, vegetables, fruit, growing timber or any other form of property or to fisheries.
- (3) The appropriate authority shall not grant a licence under this regulation unless they are satisfied-
 - (a) that there is no satisfactory alternative, and
 - (b) that the action authorised will not be detrimental to the maintenance of the population of the species concerned at a favourable conservation status in their natural range.
- (4) For the purposes of this regulation "the appropriate authority" means-
 - (a) in the case of a licence under any of sub-paragraphs (a) to (d) of paragraph (2), the appropriate nature conservation body; and
 - (b) in the case of a licence under any of sub-paragraphs (e) to (g) of that paragraph, the agriculture Minister.
- (5) The agriculture Minister shall from time to time consult with the nature conservation bodies as to the exercise of his functions under this regulation; and he shall not grant a licence of any description unless he has been advised by the appropriate nature conservation body as to the circumstances in which, in their opinion, licences of that description should be granted.

Appendix D: Designated Sites

List of Scheduled Ancient Monuments

- 1. Wishart Arch, East Port of Dundee
- 2. Stone Circle, Gourdie
- 3. Paddock Stone, standing stone 90m NE of Greystone House
- 4. Powrie Castle, Powrie
- 5. Cairn Greg, cairn 430m ESE of North Gates
- 6. Fort, Dundee Law
- 7. Benvie, enclosure 50m SE of Benvie Church
- 8. Souterrains, 250m NNE of Mains of Grey
- 9. Souterrain, 250m NE of Barns of Claverhouse
- 10. Souterrain, 100m SE of North Gates
- 11. Cursus and barrows SW of Greystane Lodge
- 12. Site of Hospital of St. John the Baptist, Broughty Ferry Road
- 13. Claypotts Castle
- 14. Broughty Ferry Castle

List of Conservation Areas

- 1. Lochee
- 2. Logie
- 3. Broughty Ferry
- 4. Trottick
- 5. West Ferry
- 6. Grove
- 7. Forthill
- 8. Reres Hill
- 9. Baxter Park
- 10. Maryfield
- 11. West End Suburbs
- 12. West End Lanes
- 13. Law Terraces
- 14. Blackness
- 15. University
- 16. Central
- 17. Crescents

List of Natural Heritage Sites

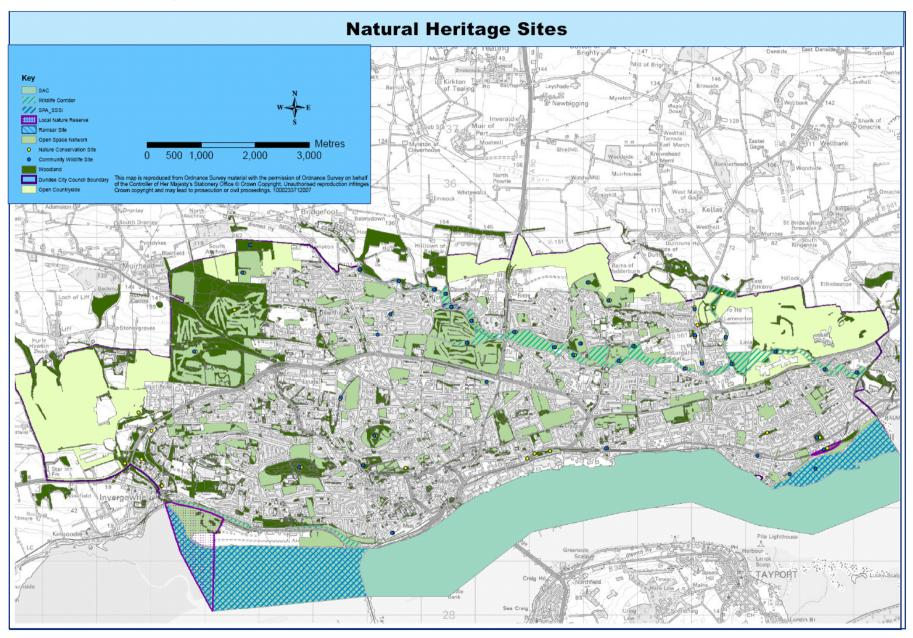
- 1. The Tay Estuary Special Area of Conservation and Special Protection Area
- 2. Broughty Ferry Beach Ramsar Site
- 3. Inner Tay Estuary Ramsar Site
- 4. Monifieth Bay Site of Special Scientific Interest
- 5. Invergowrie Bay Site of Special Scientific Interest
- 6. Fowlis Den Site of Special Scientific Interest (not actually in the authority area, but shares a boundary)
- 7. Broughty Ferry Local Nature Reserve
- 8. Inner Tay Estuary Local Nature Reserve
- 9. Trottick Ponds Local Nature Reserve

Nature Conservation Sites		Community	Wildlife Sites
1.	Swallow Hotel	1.	Camperdown Park
2.	Denhead of Gray	2.	Clatto (South)
3.	Technology Park (1)	3.	Clatto, Baldragon Wood
4.	Technology Park (2)	4.	Baldovan
5.	Technology Park (3)	5.	Balmuirefield
6.	Camperdown Park (South)	6.	Derwent Avenue

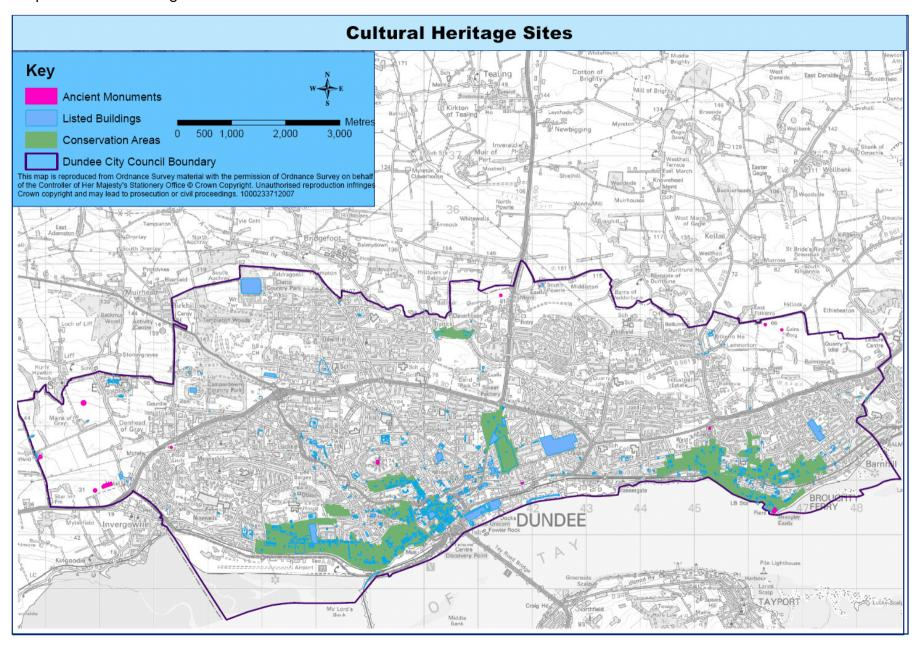
- Camperdown Park (North)
- 8. Clatto
- 9. Baldragonwood
- 10. Dismantled Railway (Balfield)
- 11. Dudhope
- 12. Law Hill
- 13. Baldovan
- 14. Balmuirfield
- 15. Former DRI
- 16. Railyards
- 17. Caird Park
- 18. Mill O Mains
- 19. Trottick (1)
- 20. Trottick (2)
- 21. Trottick (3)
- 22. Finlathen (1)
- 23. Finlathen (2)
- 24. B/Ferry Rd (1)
- 25. B/Ferry Rd (2)
- 26. B/Ferry Rd (3)
- 27. B/Ferry Rd (4)
- 28. Longhaugh Quarry
- 29. Middleton Wood
- 30. Braeview
- 31. St Saviours
- 32. Whitfield Cottages
- 33. Baluniefield
- 34. West Pitkerro Rd (1)
- 35. West Pitkerro Rd (2)
- 36. Pitkerro Mill
- 37. Pitkerro Mill (2)
- 38. Drumsturdy Wood (1)
- 39. Drumsturdy Wood (2)
- 40. West Pitkerro (1)
- 41. West Pitkerro (2)
- 42. Anton Rd
- 43. Linlathen
- 44. Balgillo East
- 45. Panmuirfield
- 46. Reres Hill
- 47. Shiell Street
- 48. Dighty (Pitkerro Rd)
- 49. BalgayHill

- Gillburn Rd
- 8. Dundee to Newtyle Railway (dis
- 9. Balgay Park
- 10. Roseangle
- 11. Lochee Rd
- 12. Dundee Law
- 13. Mains Terrace
- 14. Den O Mains
- 15. Trottick (1)
- 16. Trottick (2)
- 17. Trottick (3)
- 18. Finlathen (West)
- 19. Fillathen (East)
- 20. Former Longhaugh Quarry
- 21. Dighty (Pitkerro)
- 22. Whitfield (North 1)
- 23. Whitfield (North 2)
- 24. Broughty Ferry Rd
- 25. Dighty (Douglas)
- 26. Drumgeith Rd
- 27. Balunefield
- 28. West Pitkerro Rd (South)
- 29. West Pitkerro Rd (North)
- 30. Kellas Rd
- 31. B/F Station
- 32. B/Ferry Beach (2)
- 33. Reres Hill
- 34. Balgillo
- 35. Linlathen
- 36. Linlathen (North)
- 37. Dighty (West Pitkerro)
- 38. Mill O Mains
- 39. Shiell Street
- 40. B/Ferry Beach
- 41. Panmuirfield

Map of Natural Heritage Sites



Map of Cultural Heritage Sites



Appendix E. Made and maintained path network (excluding Core Paths)

Country Parks

Camperdown 1.9km Templeton Woods 3.6km Clatto 2.2km

City Parks

Caird Park, 1.9km Dawson Park, 2.0km

Baxter Park, 1.4km

Greater Balgay Park, (including Balgay Hill, Lochee Park and Victoria Park), 6.7km

South Rd Park, 2.1km

Broughty Ferry Esplanade and beach (including Castle Green, Windmill Garden and Barnhill Rock Garden).0.7km

City Heritage Parks

Dighty Linear Park (including Trottick Ponds LNR 0km, Mill o Mains Park 0.4km, Finlathon Park 1.5km, Bell Tree Park 0.7km) 2.6km

The Law 1.2km,

Stobsmuir Ponds 0.5km,

Firth of Tay Linear Park (including Riverside Nature Park), 3.2km

Reres Hill 0.9km,

Dudhope Park 1.4km,

Trottick Ponds Local Nature Reserve (see Dighty Linear Park above)

Duntrune Demonstration Garden 0km.

Neighbourhood Parks

Magdelene Green 0.1km,

Orchar Park 0.2km,

Finlathon Park (see Dighty Linear Park above),

Whitfield Green (under development),

Fintry Park 0.8km,

Fairmuir Park 0.3km,

Middleton Community Woodland 0.7km

Broughty Ferry Local Nature Reserve 0km

The Miley 0km.

Total in these spaces 34.4km made paths which are not Core Paths